

V 7607

P55 Q3

919

Copy 1

DEPARTMENT  
OF  
POLICE

---


City of Pittsfield  
Massachusetts




Class HV 7607

Book .T 55Q 3

1919





**ACTS, ORDINANCES  
RULES AND  
REGULATIONS**

**FOR THE GOVERNMENT AND  
DISCIPLINE OF THE**

*Pittsfield, Mass.*  
**POLICE DEPARTMENT**

**OF THE**

**CITY OF PITTSFIELD  
MASSACHUSETTS**



---

**ADOPTED 1913  
ADOPTED 1919**

---

HV 7607  
P55 Q3  
1919

**COPY OF OATH THAT POLICE  
OFFICERS TAKE IN THE CITY  
OF PITTSFIELD, MASS.**

---

“I, ....., do solemnly swear that I will bear true faith and allegiance to the United States of America and the Commonwealth of Massachusetts and will support the constitutions and laws thereof. So help me God.

“I, ....., do solemnly swear that I will faithfully and impartially discharge and perform all the duties incumbent on me as a police officer of the city of Pittsfield.

They shall also subscribe their names to the following agreement:

“I, ....., hereby accept the office of..... on the police force of the city of Pittsfield, and agree to obey and be bound by such rules and regulations as are or may be, from time to time, laid down for the government of the police department of said city.”

City of Pittsfield

June 24, 1931



## RULE 1.

## CHIEF

Section 1. The Chief of Police shall be subject to the ordinance "establishing and defining the duties of the Police Department," and to the Rules, Regulations, and orders of the Mayor and Aldermen, and shall devote his whole time to the duties of his office.

Section 2. All orders to the Chief shall emanate from, and be issued to him only by the Mayor and all orders to the Police Force shall be issued by the Chief, and in his absence by the Captain in such manner as circumstances may require.

Section 3. In performing the duties of his office, the Chief shall have power to promulgate orders to the officers and members of the Police Force, consistent with the Statute Laws, City Ordinances, and the Rules and Regulations of the Department. Such orders shall be written or printed, and all members of the force shall observe and obey them. Copies of all orders shall be kept in the Chief's office.

## AMENDMENTS TO RULE 1

Section 4. The Chief of Police shall fix the hours of tours of duty of every member and every employee of the Dept.

Section 5. All correspondence on any matter relating to Police Business of any kind must go through the office of the Chief and be signed by the Chief., etc., etc.

And all correspondence relating to Police business received by any member of the department shall be immediately turned over to the Chief.

Section 6. The Mayor and Aldermen may suspend any Officer or member of the Department for cause sufficient in their discretion. The Chief may, by an order in writing, suspend any Officer or member who shall refuse to obey orders of his Superiors or shall be guilty of improper or disorderly conduct, for a period not exceeding Thirty Days, or impose a fine not to exceed in amount the salary

of one month, and may impose both penalties, there shall be a right of appeal to the Mayor and Aldermen from any decision of the Chief hereunder, provided that such appeal in writing shall be filed with the City Clerk within three days from such suspension or fine.

## RULE 2.

### CAPTAINS

Section 1. The Captains shall have general supervision of the Patrolmen while on duty. They shall see to it that each officer is supplied with the necessary equipment and a copy of the Rules and Regulations; they shall instruct the officers in the discharge of their duties, and shall see that all orders, notices or instructions are made known to them in such manner as may be directed; they shall, under the direction of the Chief, divide the city into routes for patrol duty, and shall assign members of the force to patrol such routes. Their hours of duty shall be prescribed by the Chief.

Section 3. They shall report to the Chief every case of sickness, misconduct, insubordination, absence without leave or from roll-call, and neglect of or unfitness for duty. At roll-call they shall communicate all necessary information to the men.

Section 3. They shall, under their superior officers, have charge of the stations; shall see that the rules which apply thereto are enforced.

Section 4. They shall keep, or cause to be kept, a record called the Force-Book, containing the name of every member of the force, his age, birthplace, former occupation, present residence, when appointed, when sworn, when discharged, and any other necessary or important information.

Section 5. They shall daily transmit to the Chief a report of all matters of importance occurring during the preceding twenty-four hours ending at 8 o'clock a. m. They shall on the last day of each month, transmit to the Chief a full and correct synopsis of all Police Work done for the current month, and on the last day of each year, a full synopsis of the Police Work for the year.

**RULE 3.****INSPECTORS**

The Inspectors, in the absence of the Captains, shall have all their authority, and shall perform all their duties. They shall assist the Captains in the discharge of their duties, and shall render such other services as may be required, under the direction of the Chief. Their hours of duty shall be prescribed by the Chief.

**RULE 4.****SERGEANTS**

Section 1. The Sergeants assigned to street duty shall have charge of all the officers on their beats during their tours of duty; they shall see that all the orders and instructions to the officers on their watch are obeyed, and may give such special instructions as may be required to that end; and they shall be held responsible for the appearance and discipline of the officers under them while on duty, especially violation of the rules or orders by patrolmen. Unless otherwise ordered, their duty shall be upon the street. They shall constantly and faithfully patrol the city, visiting every route on each tour of duty when practicable. They shall report each by telephone from any call box in the city.

Section 2. They shall render daily written reports to the Captains.

**RULE 5.****MATRON**

Section 1. The Police Matron shall reside within a reasonable distance of the Station-House, and shall hold herself in readiness to respond to any call therefrom at any hour of the day or night; she shall have entire care and charge of women held under arrest in the Station-House; she shall be controlled in the treatment of prisoners by the rules regulating the treatment of male prisoners, as far as they are applicable; and she shall be subject to the orders of the Chief, or in his absence, to the officer in charge for assistance.

Section 2. The Matron shall report to the officer in charge any intended absence from the Station-House or her place of residence, leaving if possible, her address for use in case of emergency. Upon her return to duty she shall report the fact to the officer in charge.

**RULE 6.****CLERK**

The officers' equipment, supplies and stationery, as well as money and articles found, or taken from prisoners, shall be given into the custody of the Clerk, the Clerk being designated by the Chief.

**RULE 7.****SUPERINTENDENT OF POLICE  
SIGNAL SYSTEM**

Section 1. The Superintendent of the Signal System shall have general supervision of the Police Signal System, and the control and direction of all electricians, inspectors, linemen and other employees engaged in the construction and maintenance thereof.

Section 2. He shall see that the instruments, batteries, lines and boxes are kept in proper order and constantly ready for service. He shall be immediately notified of any defects in the system, and shall take prompt measures to remedy the same.

**RULE 8.****MAN IN CHARGE**

Section 1. The man in charge will answer all telephone calls, taking care to be civil and courteous in his speech with all people with whom he converses, either over the telephone or who may come to the office to make complaints or seek information.

Section 2. Before a person is locked up, his name and complete description shall be taken before he is put in the lockup, if possible to do so, and everything in his possession must be taken from him, including all letters, papers and books, and safely kept. Every facility must be offered prisoners locked up to communicate with their friends or get counsel, provided they are able to pay for the service, if expense is incurred, and the official in charge of the station sanctions it.

Section 3. The man in charge during his tour of duty will visit the prisoners in custody every hour during the day and night.

Section 4. It shall be the duty of the Man in Charge to see that the recording instrument is in proper order, and report any defect to the Chief.

**RULE 9.****SPECIAL POLICE**

Section 1. The Police Committee will, upon the written application of any responsible firm or person, recommend suitable persons to be Special Police Officers, to serve without pay from the city. Such officers may be removed at any time by resolution of the Police Committee without charges or hearing.

Section 2. No person will be appointed a Special Police Officer who is under twenty-one or over sixty years of age; or who is not a citizen of Pittsfield, or who is not able to read and write the English language; or who is not of good moral character.

Section 3. Special Police Officers must be supplied with a badge bearing the words "Special Police," and such other equipment as may be deemed necessary by the Chief. They shall be subject to the Rules and Regulations of the Police Department.

**RULE 10.****PATROLMEN**

1. Every Patrolman shall treat his superiors with respect, and his demeanor to his associates on the force shall be courteous and considerate, guarding himself against envy, jealousy and other unfriendly feelings. He shall refrain from all communications to their discredit except to his superior officers, to whom it is his duty to report every neglect or disobedience of orders that may come to his knowledge. He shall not criticise nor discredit any orders given, or methods employed in the service of the Department; and at all times shall promptly answer the calls and obey the orders of superior officers. Any member, believing that any order given is improper or unjust, may appeal to the Chief.

Section 2. No officer, by himself or through his friends, shall attempt or endeavor to influence in any way the Police authorities to change his beat from one place to another, except by filing an application therefor in writing with the officer in command.

Section 3. Every Patrolman shall be present at the Station at his appointed roll-calls, and if absent, shall be docked by Captain. Under the command of the Sergeant

he shall proceed to the beat assigned him with decorum, and relieve the officer whose tour of duty has expired. In case said officer is not at his post, the relieving officer shall report the fact to the Sergeant.

Section 4. Patrolmen shall not loiter, but shall continually patrol their routes, going through every street, confining their patrol within their route limits until they are regularly relieved, except in case of fire, arrest of a person, or other necessary absence. They shall not walk together, nor talk with each other nor with any other person on their routes while on duty, unless to communicate or receive information pertaining to the Department, or in the discharge of their duty. Such communications shall be as brief as possible.

Section 5. Patrolmen shall report from the signal boxes on their respective beats at such times as may be ordered by the Chief. If a patrolman should arrive at the box previous to the time designated he shall ring at once, provided he does not ring on the time designated for any other officer. He shall wait at the signal box one minute after ringing. If he should not receive an answer to his ring, he shall resume his beat.

Section 6. Patrolmen, leaving their beats, will communicate with the office as soon as possible and report same on card.

Section 7. When asked questions they shall respond with courtesy, avoiding as much as possible entering into conversation. When a street is congested or blocked by vehicles, they shall use their best efforts to clear the same, and shall see that a safe passage is provided for persons desiring to cross the street.

Section 8. When disturbance occurs, Patrolmen shall instantly proceed thereto and use their best endeavors to restore order. If any person has committed any crime, or by loud outcries or otherwise persists in disturbing the peace the person so offending shall be arrested. They shall see that sidewalks are not obstructed by persons loitering thereon. Whenever three or more persons obstruct a sidewalk, they shall courteously request them to move on, and if they unreasonably refuse to do so, they shall make arrests.

Section 9. Every Patrolman shall, as far as practicable, acquaint himself with the inhabitants of his route, shall note removals into or from the same, and shall also note and observe the streets, alleys, courts, blocks, halls and hallways thereon, and all other matters of value to the Department. He shall note and report all street and sidewalk obstructions (removing them when practicable), all places where accidents occur, all places where temporary permits are granted for building, or where openings or excavations are made, and shall see that safe and suitable accommodations are provided for the public travel. He shall also note and report all street lights not lighted at proper time or too early extinguished. He shall examine in the night time all stores on his beat, and if found open secure the same if possible, from unlawful entrance; or, if unable to do so, shall notify the Station. He shall close and secure all doors and windows found open in unoccupied buildings and take special notice of all vacant dwelling houses, to prevent malicious mischief or depredations.

Section 10. He shall cause all children, insane or demented persons who have strayed and are wandering the streets, if they are known to him, to be taken to their home, provided they reside within or near the limits of his beat, otherwise they shall be taken to the station. He shall direct all persons who are in need or want, that may come to his notice, to some charitable organization or to the agent or Office of the Department of Public Welfare. He shall note and report to his superior officers all cases of contagious diseases, sudden deaths, accidents or drownings, rendering immediate aid if possible, and shall ascertain all important particulars regarding the same, and report on card.

Section 11. Whenever any lost or abandoned child comes or is brought to the Station, he shall place the child in the temporary care of the Matron. The officer in charge of the Station shall use every means and effort to speedily find the parents or friends of the child. If the parents or friends cannot be found, he shall within a reasonable time, but not less than four hours after such finding, place the child in the care of the Department of Public Welfare, with a statement of all the facts which he may have relating thereto.

Section 12. He shall note and report all violations of the laws of the Commonwealth, City Ordinance, Rules

and Regulations of the Police Department and of the Board of Health, and all nuisances and complaints, ascertaining the names of offending parties and all necessary evidence for the purpose of prosecutions. When he is a witness to any such violations, he shall arrest the offenders, unless otherwise directed.

Section 13. He shall strictly watch the conduct of all persons of known bad character, fixing in his mind impressions as will enable him to recognize them whenever necessary; and he shall, if possible, learn their names, note and report their movements, haunts, residences and occupations, and shall bring to the Station all such persons found on the street late at night. He shall pay particular attention to anything of a suspicious nature which he may observe and shall report the same to his superior officers.

Section 14. He shall note and report all places where intoxicating liquors are sold illegally, whether licensed or unlicensed, and all places where the conditions of the licenses are not fully complied with; also all places where gaming is being conducted, and houses of assignation or ill fame. He shall also make note, for reference, of all night-walkers, when and where they are seen, and the attending circumstances and shall note and report all dancing places and places of amusement, and the character of the places and of the people who attend them. He shall note and report all venders of policy or lottery tickets and promoters of gatherings which are contrary to law.

Section 15. He shall note all junk-shops, second-hand dealers' and pawnbrokers' places, and as far as possible the persons who deal with such places, to see that stolen goods are not sold thereat. He shall note all rag-pickers to see that they display their badges and comply with the regulations governing them, and shall examine their stock on the street or elsewhere, if he should suspect wrong-doing.

Section 16. He shall note and report all cases of fast driving and cruelty to animals, all cases of unlicensed vehicles, and all cases where the drivers of licensed vehicles fail to display numbers or cards, are uncivil or demand illegal fares, or fail to conform to any other lawful provision made for their regulation.

Section 17. He shall ascertain the purpose of any person found begging on the street, or going from door to door soliciting alms. If satisfied that the person is not a vagrant, he shall direct him to the Agent or the Office of the Department of Public Welfare. He shall caution every person found peddling without a license, shall take his name and residence, and upon a repetition of the offense shall arrest the offender.

Section 18. He may examine any persons he may see walking abroad after ten o'clock at night, whom he may have reasons to suspect of any unlawful purpose, and may ask them their business abroad at such time and whither they are going. This authority must be exercised with due regard to the individual rights of such persons.

Section 19. When any person charges another with crime, and insists that the party so charged shall be taken into custody, the officer shall require the accuser, if unknown to him, or if there is sufficient reason for it, to go with the accused to the Station. When it becomes necessary to make arrest, he shall do so as quietly as possible, using only sufficient force to secure his prisoner. IN NO INSTANCE SHALL HE STRIKE A PRISONER EXCEPT IN SELF-DEFENCE.

Section 20. Any member of the Department making an arrest shall appear at the next session of the court to make the complaint in person, unless the prisoner may have been released in the meantime.

Section 21. Officers shall not interfere in civil matters except to prevent a breach of the peace, or to suppress a disturbance. In case of resistance or interference when making an arrest, and no other officer is within call, he may, in the name of the Commonwealth of Massachusetts, demand the aid of citizens present. If an officer pursues a person suspected of felony, it is his duty to follow the criminal wherever he may go; if the criminal takes refuge in any house or building, the officer, after stating his office and object, and demanding admission, and being refused, or if there should be no response to such demand, may forcibly enter the premises and arrest the offenders. Forcing the door should never be resorted to except in such extreme cases.

Section 22. All money or property coming into the possession of any member of the Police Department by virtue of his office whether lost, abandoned, recovered, or to be used in evidence, shall be delivered to the officer designated by the Chief to receive the same, and shall be kept in his custody until such time as he may be directed to deliver it to the owner or other proper person, and the officer shall take a receipt therefor. A description of all in such a manner as to identify it at any time.

Section 23. Every Police Officer shall keep a private record of his work, with day and date, in a diary furnished from the Chief's office, entering therein all matters of importance of an official nature, and preserve the same.

Section 24. He shall each day, at such times and in such manner as shall be appointed, make a report of all important information that has come to his knowledge during the previous twenty-four hours, or since his last report, exhibiting his diary if requested. He shall, in the above manner, make a written daily report of any matter referred to him individually, or to the members of the force collectively. The Patrolmen shall report to the Captain, accompanying their reports with the reports of their men, and with such remarks endorsed thereon as may be necessary or desirable.

Section 25. When a Patrolman discovers a fire, he shall first ascertain if it can be extinguished without alarm; if not, he shall at once proceed to the nearest signal box and give the alarm after which he shall remain near the box to direct firemen when they arrive. He shall note the time and his position, when he gives an alarm or hears one and any important circumstances connected therewith. No officer shall leave the scene of a fire until excused by the Sergeant or officer in charge.

Section 26. When a fire occurs the officers designated therefor shall immediately proceed thereto. The streets shall be at once roped off and kept free from vehicles and people so that the firemen shall not be obstructed in their work. During a fire special attention shall be given to the protection of property and the prevention of crime. The officer who arrives first at the scene of the fire shall have precedence and control over the other officers who may come, until a superior officer arrives. If reinforcements are needed, notice shall be sent at once to the Station.

Section 27. Patrolmen will remain on posts until relieved. They may station themselves at that point nearest the Station about relieving time.

## **RULE 11.**

### **CONDUCT OF MEMBERS**

Section 1. All persons connected with the Police Department shall reside in the City of Pittsfield and shall not leave the city without permission of the Chief, excepting during the regular annual vacation or day off, or as otherwise provided in these rules. Before leaving the city a member shall give such information as may enable the Chief to communicate with him without delay. All members shall report their places of residence with such particularity as to enable them to be easily found, and also report any changes of residence within twenty-four hours after such changes shall occur. Residence and changes of residence shall be reported to the Captain.

Section 2. Members of the Department shall hold themselves in readiness at all times to answer the call and obey the order of their superior officers. They shall devote their whole time and attention to the business of the Department, and are expressly prohibited from engaging in any private business whatsoever, including private detective or police work, excepting special duty or service with the consent of the Chief or officer in charge of the Department. Application for such service shall be made to the Chief or Commanding Officer, who may make necessary detail for the same. Although certain hours are allotted to each member of the force for ordinary duty, yet he must be prepared at all times to report and act immediately. Punctual attendance, prompt obedience to all orders, and a strict conformity with these Rules and Regulations shall be rigidly enforced.

Section 3. All members of this Department shall be deemed to be always on duty. Hours shall be regulated by the officer in charge and all officers shall have the same responsibility in the suppression of disturbances and the arrest of offenders when not in uniform as when in uniform.

Section 4. Every member of the Department shall be quiet, civil and orderly in the performance of his duty, shall be attentive and zealous, exercising patience and forbearance, and at all times, even under provocation, shall refrain from harsh, violent, coarse or profane language.

Section 5. No member of the Department shall receive a present from the men under his command, nor shall any member receive from any person any compensation, reward, gift or present for any service rendered or injury or damage received, except upon permission of the Police Committee. No member shall directly or indirectly, accept from any person liable to arrest or complaint or in custody, or after his discharge therefrom, or from any friend or friends of such person, any gratuity, gift or reward, whatsoever, or be concerned directly or indirectly, in any compromise arrangement, or settlement between criminals and persons who have suffered by their acts.

Section 6. No member shall allow the use of his name for any ball, fair, festival, or exhibition, either for promoting the same or to be individually the recipient of any benefit thereof; and no subscription, solicitation for subscription or contribution shall be made by any member of the Department, for another member of the Department, unless specially authorized by the Chief.

Section 7. No member of the Department shall communicate to any person not connected with the Department any information concerning Police business. Nor shall he communicate to any other officer any special orders he may have received; nor shall he communicate to anyone where or in what work any officer may be engaged, except by permission of the Chief or the officer in charge of the Station. No member shall communicate to any person information which may enable him to dispose of or secrete any valuable things stolen or otherwise unlawfully obtained or held.

Section 8. Members of the Department should not use their weapons except in urgent cases. They should not interfere idly or unnecessarily in matters coming within their observation; but when required to interfere, shall act with firmness and decision. In time of peril officers should be careful to act together and protect each other and give each other prompt and energetic assistance and support. Whoever shrinks from danger and responsibility at such a moment shall be reported and will be tried for cowardice.

Section 9. No member of the Department while on duty, shall drink any intoxicating liquors; nor, while on duty or in uniform, shall he enter any place in which in-

toxicating liquors are sold or furnished, except in the immediate performance of his duty. No intoxicating drink shall be introduced, upon any pretext, into the Station, unless ordered by a physician of the officer in command of the Station. **NO MEMBER OF THE DEPARTMENT WILL BE ALLOWED TO SMOKE WHILE IN UNIFORM, ON THE STREET OR IN ANY PUBLIC PLACE.**

Section 10. Members of the Department shall avoid all religious or political discussion at the Station, and elsewhere, while on duty or in uniform. They shall not interfere or make any use of their office in elections, but may quietly exercise the right of suffrage as other citizens.

Section 11. Members of the Department are required to speak the truth at all times and under all circumstances. Any who wilfully depart from the truth are unfit for the service, and shall be immediately suspended. In any case where they are not allowed by the rules of the service to divulge the facts within their knowledge, they shall say nothing.

Section 12. No member shall be permitted to apply for a warrant for an assault upon himself without first reporting the case through his superior officers, and obtaining from them permission to make such application. No officer shall apply for a warrant for arrest or for a search warrant except with the approval of his superior officer.

Section 13. When passing or addressing his superior officers, every member shall salute them, whether in uniform or not, by raising his hand to the rim of the hat or the visor of the cap. It is the duty of the subordinate to salute first, and the superior to return it. Officers will salute superiors at all times when they meet them. Men in the ranks will not salute unless ordered by the officer in command. Upon entering the office of the Mayor or Chief, officers will remove their hats or caps.

Section 14. A vacation of two weeks shall be allowed each member of the Department to be taken at such time as the Chief shall decide. No member shall be allowed to sell or dispose of the time allowed him for a vacation to any other member without the consent of the Chief or Captain.

Section 15. In the exercise of the criminal powers of constables, police officers are officers of the Commonwealth, and may be required to go into another part of the State to arrest criminals, or for other duties. No extra compensation shall be allowed for such service except upon recommendation of the Chief and the approval of the Police Committee.

Section 16. Whenever any member of the Department resigns or is discharged, he shall surrender to the Chief of Police his badge, number, book of regulations, memorandum books, Police buttons and other equipment.

Section 17. Any officer desiring leave of absence must get the same from the Chief or Captain, by applying in person; and any officer reporting sick must do so to the Chief or Captain. This rule is imperative.

## **RULE 12.**

### **PAY**

Section 1. Full pay shall be allowed members of the Police Force during the regular vacation of two weeks, excepting so far as such pay or any part thereof may have been forfeited for any cause as provided in the Police Rules and Regulations. In no other case when members are absent shall any pay be allowed, except that when a member is injured or incapacitated as a result of duty, he may be allowed such compensation for loss of time as may be recommended by the Chief and approved by the Police Committee.

Section 2. A certificate from the City Physician, endorsed by the Chief, stating the nature and probable cause of disability shall be required from all members petitioning for pay for loss of time caused by injuries resulting from duty.

Section 3. It is expressly forbidden members of the Department to receive liquor, cigars or other gratuities from persons engaged in the manufacture or sale of intoxicating liquors.

## **RULE 13.**

### **STATION**

Section 1. The station shall be used exclusively for Police business. Civility and attention shall always be shown to any person who may come there on business. No person, other than members of the Department, shall

be permitted to remain in the Station without permission of the officer in charge. No person except the superior officers of the Department shall be allowed to enter behind the desk of the General Office and the door must be kept closed.

Section 2. The photographs of persons collected for the use of the Department shall be privately kept, and shall not be exhibited to any person other than members of the Department except by permission of the Chief or Inspectors. Neither correspondence, photographs, evidence or information relating to Police business shall be given to any person for publication, except for the purpose of aiding the Department in the prosecution of its work and with the permission of the Chief.

Section 3. When a woman is brought to the Station for detention, she shall immediately be placed in the care of the Matron, and no person or officer shall be allowed to converse with her except by permission of the officer in charge of the Station.

Section 4. The cells of the Station shall be kept clean and well-ventilated. The door of every cell shall be carefully locked when prisoners are confined therein, and the keys shall be kept in the office. No person shall be allowed to visit the cells excepting the officer in command of the Station and the officer detailed for that purpose, unless by permission of the officer in charge. No member of the Department, except the Chief, Captains, or some other member authorized by them, shall hold any conversation with any prisoner confined in the cells unless in the presence of the officer in charge.

Section 5. Prisoners shall be made as comfortable as possible and shall be furnished with necessary food. Other refreshments may be purchased for them out of money taken from them provided the charge against them does not relate to the money.

Section 6. All purchases of property required for the use of the Department, and all contracts for services to be rendered, or for repairs needed, and all outlay for any purpose, shall be made by and under the direction of the Chief, excepting as otherwise provided herein, or by the Statutes of the Commonwealth, or by the Ordinances of the City of Pittsfield.

Section 7. The strictest economy consistent with regard for the comfort of the men and the transaction of business shall be observed in the use of fuel and light, and care shall be taken that the property and furnishings of the Department shall neither be wasted, injured or destroyed.

Section 8. No person will be allowed at roll-call except members of the Department unless by invitation of the Chief or Captain or man in charge in extraordinary cases.

Section 9. Members of the Department are expressly forbidden to give information to reporters about cases that are in charge of the Detective Bureau. Such information must come from members of the Bureau.

#### **RULE 14.**

#### **PRISONERS**

Section 1. All persons taken to the station under arrest shall be placed immediately before the officer in charge, who shall enter the arrest in the daily arrest record, taking a complete description of the prisoner, and everything in his possession must be taken away and kept safely.

Section 2. Officers are strictly forbidden to bandy words with prisoners, and the use of profane or abusive language or personal violence offered to any prisoner will be sufficient cause for dismissal from the force.

Section 3. Officers in charge of the Station will visit or cause to be visited all persons in their custody at least once every hour during the day and night.

Section 4. No Officer shall interest himself in the affair of any prisoner either by sending for a lawyer or bondsman without permission from officer in charge of the Station.

Section 5. When a person is taken to the Station suffering from wounds or injuries of a serious nature, the City Physician shall be called. If the Physician so advises, the arrested person will be taken to a hospital and while in the hospital such person shall be in the legal custody of the police. If the wounds or injuries appear to have been inflicted by the arresting officer, the officer in charge shall record the fact upon the blotter journal and the commanding officer shall forthwith inquire into the case, and if it shall appear that unjustifiable violence was used, he shall prefer charges against the offender.

## RULE 15.

## CHARGES AND TRIALS

Section 1. Whenever charges shall be preferred against any member of the Department, such charges shall contain full specifications and shall be made in writing and signed by the person making the complaint. The officer to whom the complaint is made shall direct the complainant to put it in writing. All complaints or charges against officers of the force shall be immediately transmitted to the Chief.

Section 2. Whenever, upon a complaint against any member of the Police Department, a hearing shall be ordered by the Mayor and Police Committee, notice of the time and place of hearing, together with a copy of the complaint and specifications shall be served upon the accused party at least two days before the date of the hearing. Such notice shall be served by delivering it to the accused person or leaving it at his last or usual place of abode.

Section 3. Any member of the Department, who shall, while charges are pending against him, either before trial or judgment, cause any person to interfere personally or by letter in his behalf with the Police Committee, shall be reported to the said Committee and thereupon be tried in the charge of "Conduct unbecoming an Officer." Charges may be voted frivolous and dismissed without a hearing. Unless otherwise ordered, judgments and penalties shall be read at all roll-calls, within twenty-four hours after the receipt thereof, by the officer in charge of the Department.

Section 4. Except in extraordinary cases, to be determined by the Mayor and Police Committee before whom a hearing is held, counsel shall not be allowed either for the complainant or the defendant. Objections to testimony shall be briefly stated and submitted without argument.

Section 5. Any member of the Department may be punished by the Police Committee by reprimand, fine, forfeiture of pay not exceeding thirty days, suspension from duty, or dismissal from the Department as provided in the City Ordinances, on conviction of any of the following offenses, to wit:—

Ignorance of the Rules and Regulations of the Department.

Neglect of Duty.  
 Intoxication.  
 Insubordination.  
 Immoral conduct.  
 Any illegal offense.  
 Absence without leave.  
 Disrespect to a superior officer.  
 Incapacity, mental or physical.  
 Conduct unbecoming an officer.  
 Neglect or disobedience of orders.  
 Sitting down while on patrol duty.  
 Continued neglect to pay just debts.  
 Any act of abusive conduct or oppression.  
 Contracting a debt under fraudulent pretenses.  
 Conduct injurious to the public peace or welfare.  
 Failure to report any known violation of the law.  
 Not properly patrolling his beat during his tour of duty.  
 False statements either as a witness or to his superior officer.

Cowardice, or failure to support a fellow officer in time of need or peril.

Any act contrary to the good order and discipline of the Department.

Causing any one to interfere or make solicitation in his behalf with the Committee or any superior officers.

Conversing during the tour of patrol duty with another member of the force or with a citizen, without good cause therefor; or any other violation of the rules.

A third conviction of any of the foregoing offenses shall be punished by discharge or dismissal from the force, whether the three offenses are of the same or different in character.

## RULE 16.

### UNIFORMS

Section 1. Every officer shall wear a prescribed uniform and badge while on duty or in court, unless he obtains permission from his superior officer to do otherwise. He shall not wear such uniform or badge while suspended from duty. He shall wear the police badge on the left breast of the coat when on duty, and on the left breast of the vest at all times when in citizen's dress.

## SUPERIOR OFFICERS' FROCK COATS

Section 2. The Chief and Captain shall each wear a dark blue, double-breasted frock coat when on parade or inspection, and made so that it can be buttoned up to the neck, of the following style:—the skirt one inch above the center of the knee-pan; two inside breast pockets and one pocket in each skirt; a row of eight police buttons on each side of breast sewed by twos; four buttons on each cuff and three on each skirt behind. The Captains and Sergeants shall wear the same style and pattern of dress coat as the Chief, with the exception that there shall be six instead of eight buttons on the breast and three instead of four buttons on each cuff. When on duty in the office they may wear a blouse or sack coat.

## PATROLMEN'S FROCK COAT

Section 3. Patrolmen shall wear dark-blue, single breasted frock coats, so made that they can be buttoned up to the throat, of the following style:—A row of five police buttons on the breast, two on each cuff, and two on each skirt behind, the side edges to be half the length of the skirt; edges double stitched one-eighth inch; sleeves to match, with plain round buttons; two inside breast-pockets, and one pocket behind in each skirt; waist two and one-quarter inches below the natural waist; skirt one inch above the center of the knee-pan.

## PATROLMEN'S SACK COAT

Section 4. During the summer, Patrolmen shall wear dark-blue, single breasted skeleton sack coats, of a standard cloth, with a single row of five police buttons. The summer uniform shall be worn as the Chief may direct, and may be worn at all times by officers detailed for duty at headquarters. Coats must be buttoned at all times when on duty.

## TROUSERS

Section 5. All members of the Department shall wear dark-blue trousers.

### SUPERIOR OFFICERS' CAPS

Section 6. The Chief and Captain shall each wear a cap of a pattern designated by the Police Committee, having emblems with letters indicating rank in the center. The Captains, and Sergeants shall wear the same style of cap with regulation emblems.

### PATROLMEN'S CAPS

Section 7. Patrolmen shall wear caps of a pattern designated by the Police Committee with regulation emblems.

### SUPERIOR OFFICERS' INSIGNIA

Section 8. The Chief and Superior Officers shall wear shoulder straps indicative of their rank. The Sergeants shall wear on each sleeve three chevrons, indicative of their rank. The Chevrons for dresscoats and blouses shall be of blue cloth braid.

### SERVICE STRIPES

Section 9. Every patrolman shall wear a strip of Cadet Blue cloth on sleeve for every five years of service. The Chief, Captains and Sergeants shall wear a stripe of gold braid for each five years of service.

### GLOVES

Section 10. White cotton gloves shall be worn during the warm months by officers during the day duty, as directed by the Chief; also winter gloves shall be worn during the cold months, of a style and pattern approved by the Chief.

### SHOES

Section 11. Black Shoes shall be worn at all times when in uniform.

### EQUIPMENT

Section 12. Belts shall be made of the same material and pattern as the sample at Police Headquarters, and shall be worn always with the dress-coat. The belt-clubs shall not exceed twenty-four inches in length. A pocket club, not exceeding fourteen inches in length, may be carried when directed by the Chief. The night club shall be the same as the day club. All officers shall also carry revolvers while on duty. Members will be responsible for equipment furnished and shall keep the same in good order.

## COLLARS

Section 13. A white standing collar, not less than 2 inches high, shall be worn on Inspection and Parade.

## CHANGE OF UNIFORMS

Section 14. Change of uniforms shall take place at the time designated by the Chief.

## INSPECTION DAY

Section 15. Inspection day of the Department will be held annually in the month of May on a date designated by the Mayor and Police committee. All officers will appear in full dress uniform at the time allotted without extra remuneration for extra duty entailed in this inspection.

## HINTS AND SUGGESTIONS TO POLICE OFFICERS

You have been appointed and have accepted of an office in which the responsibilities and duties are more varied and difficult, and in which the trust reposed in you is of more importance to the public and to yourself, than is generally admitted.

You have undertaken the work of an executive officer of the criminal law, and of the ordinances of the City of Pittsfield, and as a conservator of the peace, your acts will be subject to the observation and the criticism of the public; and upon the standpoint which you assume, and the course you pursue, depends the credit of the department to which you belong, and your success as an officer.

Hold your word sacred; no matter when, where or to whom given.

When on your beat, do not play the idler by lounging in doorways, on corners, or against lamp-posts, nor by making long calls in stores or shops, but patrol your beat honestly and faithfully and make it your business to know what is going on in every part of it as far as practicable; let no person or circumstance escape your notice. You should be able at all times to give information respecting any circumstance of importance occurring thereon, and if at any time anything should happen requiring your attention when you are not present, always ask yourself—"Where was I at that time?" and make a memorandum of the fact in your book.

You should learn the people residing or doing business on your beat, and protect their property; make yourself useful, and aid them in their lawful pursuits, as far as practicable, without neglecting your duties; and by an upright, and straightforward course, and a close attention to duty, try to merit the good will of all good citizens; for you know not how soon you may want their aid and sympathy, and their favor will add much to your power and influence to do good; but avoid as much as possible laying yourself under special obligation to any one, but rather let your services place others under obligation to you.

Lend a willing ear to all complaints made to you as an officer; the most unworthy may have just cause to complain, and a right to be heard.

In ordinary cases, when you are at loss what to do, or how to act, better do too little than too much.

To deprive a person of his liberty and confine him in a cell, is an important and responsible duty; and if an arrest is necessary, so is good judgment and discretion. School yourself on all occasions to keep cool, and maintain at all times a proper control of temper. He that can govern himself can control others. Never degrade your position by placing yourself on the level of a man in a passion; an officer who cannot control his temper has not the natural qualifications of a good officer.

No officer can be efficient or successful in the execution of his duties without possessing a general knowledge of the laws of the Commonwealth and of the ordinances of the City, and you should spare no pains to make yourself familiar with these matters. You should understand fully the criminal laws which you are to execute, and enough of the civil law to distinguish between the two; and for this purpose, it would be well for you to visit the courts as often as practicable, so as to make yourself familiar with their rules and practices, and when you are called to take the witness stand, give in your testimony clearly and distinctly, and loud enough to be heard by the Court and Jury, and make it as brief as you can and tell all the facts. Be careful and do not disgrace yourself in the eyes of the Court and others, by letting personal feelings or malice creep into your testimony; do not try to color the facts in the least, and never give as one reason for an arrest, "he was saucy or impudent," for if you have no other and better

reason, you were not justified in making the arrest. Remember that the mere fact of somebody ordering you to make an arrest does not justify you; you must be ascertained of the fact that some crime has been committed. Ask yourself, "what proof have I to report at the office with this person?" But if an act of great violence has been committed, you should secure the offender at the first possible moment, and to do so, you are to use no more force than is necessary to protect yourself and secure your man. Remember that it is no part of your duty to punish. In arresting intoxicated persons who resist the officer, it would be well for you to take the same view of the case you would of an insane person who is not responsible for his actions. Confine him so he cannot harm any one, and if he cannot walk, or if he refuses to do so, if help is not at hand, send to the office, or for a suitable conveyance to take him to the Station-house. It is a disgraceful and disgusting sight to see a drunken man dragged through the streets, and makes more enemies than friends with the Force; remember that the sympathy of the people is always with and for the prisoner; do this kind of business in such a way that you can face the parties who see the arrest, and feel that they have no cause to say that you abused the prisoner.

A warrant directed to the Police Officers of Pittsfield may be legally executed by you; such a warrant gives you the right, if necessary, to force an entrance to reach the person to be arrested, but remember that first there must be a demand and a refusal.

It will be well for you in all cases when you are to act upon written instructions, first to read your precept carefully and see if it is all right, for if it is not, you alone may be liable to punishment.

Whenever you find it necessary to make an arrest, and you attempt it, do not fail in your purpose, but be careful that you use no more force than is actually necessary. Calculate well your chances; better not make the attempt than to fail. In all cases be careful and do not give an order that you have not reasonable grounds to suppose you can enforce with the assistance at your command. Give all orders in a clear and decided manner, and in such a way that all who hear them may see that you have confidence in yourself, and expect to be obeyed. An order given in fear and in a trembling voice, is not worth the breath it cost to give it.

When you have a prisoner in custody, walk by his side or behind him. Do not trust him behind you; he may escape, or bystanders may mistake you for him, you being in his place.

Do not find fault and say that you have been assigned the hardest beat in the City, for some one has got that beat to patrol, and your superior officer may think you better qualified than any other officer on the Force. Do not discuss politics or religion while on duty; treat all persons kindly. A word of comfort to the afflicted, or advice to the unfortunate, will cost you nothing, and may do good; and finally, whatever duty you are called upon to perform set your mind and face to the work, and let all your acts be guided by a common sense view of men and things around you.

# CITY OF PITTSFIELD

In the Year One Thousand Nine  
Hundred and Twenty-Seven

## AN ORDINANCE

*Be it ordained by the City Council of the  
City of Pittsfield as follows:*

### VEHICULAR TRAFFIC

#### Definitions

Section 1. As used in this chapter, the words "vehicles," "horse" and "driver" shall include as follows:

"Vehicles," horses hitched to vehicles, horses ridden or led, motor vehicles of all kinds, bicycles, tricycles, propelled by hand, and everything on wheels or runners except street railway cars and light carriages for the conveyance of children.

"Horse," any beast of burden except a household pet.

"Driver," the rider or driver of a horse, the rider of wheels and the operator of a motor vehicle.

In this chapter parking shall mean the stopping of vehicles near the curb for any purpose, the unavoidable delay of traffic or accident excepted.

#### Vehicles in Motion

Section 2. Vehicles in motion, whether slow-moving or otherwise, shall keep to the right, and as near the right hand curb as possible.

Section 3. A vehicle meeting another vehicle shall pass to the right, and a vehicle overtaking another vehicle shall, in passing, keep to the left.

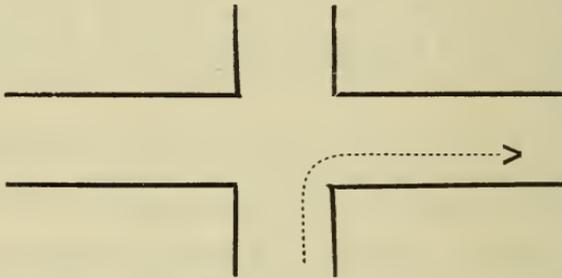
Section 4. Whenever there is not an unobstructed view of the road for at least one hundred feet ahead, the driver of a vehicle shall keep the same on the right of the middle of the travelled part of the way, if it is safe and practicable so to do.

Section 5. On a highway divided longitudinally by a parkway, reserved space for street cars, viaduct, walk, sunken way, subway or other structure or obstacle, vehicles shall keep to the right of such division.

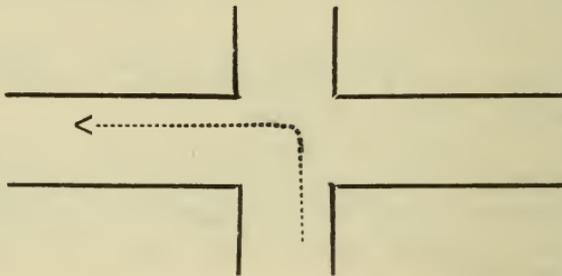
Section 6. A vehicle proceeding on street car tracks upon which a street car is approaching shall turn out when signaled to do so by the motorman or conductor of such approaching street car.

Section 7. The driver or person having charge of any vehicle, before turning the corner of any street or turning out or starting from, or stopping at the curb line of, any street, shall first see that there is sufficient space free from other vehicles, so that such turn, stop or start may be safely made, and shall then give a plainly visible or audible signal.

Section 8. A vehicle turning to the right into another street shall turn the corner as near to the curb as practicable, thus:



Section 9. A vehicle turning to the left into another street shall pass to the right of and beyond the center of the street intersection before turning, thus:



Section 10. A vehicle crossing from one side of the street to the other shall do so by turning to the left so as to head in the same direction as the traffic on that side of the street, thus:



Section 11. No person operating or having charge of a vehicle shall allow the same to come within ten feet of any vehicle in front of him when approaching and passing over a crossing which, at the time, is being used by pedestrians.

Section 12. No person shall ride, drive or cause to be driven any horse or vehicle over that part of any street which is being repaired or paved, if signs are placed prohibiting the same, or, if a watchman is on duty, without his permission.

Section 13. No person shall drive or conduct any vehicle in such manner or so constructed or so loaded as to be likely to cause delay to other vehicles or accident or injury to man, beast or property, nor shall any person ride in or on any wheeled vehicle, or ride or drive in any conveyance, or ride or drive any horse or horses, in any public way in such manner as to endanger or inconvenience public travel.

Section 14. No automobile, motorcycle or other motor vehicle shall be operated on any street or way unless it is provided with a muffler or other device to deaden and lessen the noise caused by the operation thereof.

Section 15. No person operating an automobile, motorcycle or other motor vehicle shall cause or permit the muffler or other such device to be cut out, nor shall any such vehicle be operated on any street or way within the thickly settled or business part of the city, when the muffler or other such device fails to act.

Section 16. No wagon, or other vehicle, from which there shall leak or escape kerosene, naphtha, gasoline, benzine, petroleum, turpentine, or any other oil or fluid injurious to asphalt or bitulithic pavement, shall be drawn or propelled over or along, or shall be allowed to stand upon any such pavement within any street or highway of the city.

### Stopping or Standing of Vehicles

Section 17. No vehicle shall stop in the business section of the city with its left side to the curb.

Section 18. No vehicle shall stop or stand within the inclosure of any street intersections.

Section 19. Unless in an emergency or to allow another vehicle or a pedestrian to cross its way, no vehicle shall stop in any public street except close to the curb.

Section 20. No vehicle shall be stored upon any public way within the city.

Section 21. No horse shall be left unattended in any street or highway unless securely fastened to a post or a suitable weight or unless the wheels of the vehicle to which it is harnessed are securely tied, fastened or chained.

Section 22. No person shall permit any horse or team of any kind under his charge or control to remain unattended or unhitched in any street, lane, or alley, or in any public place in the city.

Section 23. No person shall tie or fasten any horse or team of any kind to any lamp post, or to any ornamental or shade tree, shrub or vine, or to any fence or other thing erected for the protection of such tree, shrub or vine in any street, lane, alley or other public place in the city.

Section 24. Unless otherwise provided for by law, no person shall permit any vehicle under his care or control to stand upon or across any public highway, street or crosswalk, nor shall any street railway car be allowed to stop upon any street crossing, in such manner as to obstruct public travel.

Section 25. No horse or vehicle shall be allowed to stand or shall be driven on any sidewalk except when crossing the same. No person shall drive, wheel, draw or push any cart, wheelbarrow or other vehicle upon or along any sidewalk, nor, except as provided in this and the following section, shall any horse, wheelbarrow or other vehicle be placed or allowed to stand or be driven on any sidewalk; except that wares or merchandise in process of loading and unloading, shipment, or being received from shipment, may be transferred from trucks or other vehicles over the sidewalk by the use of skids, provided, however, that a passageway be kept open within the stoopline of buildings for the free passage of pedestrians, and provided also that this

section shall not apply to children's carriages drawn by hand. This section shall not apply to the apparatus, motor vehicles or wagons of the fire and police departments, ambulances, emergency repair wagons of street railways, and vehicles carrying United States mail, and nothing contained in this section shall prevent the riding or driving of horses or the moving of vehicles from private property directly across the sidewalks of any street to the roadway, or from the roadway back to such private property.

### Parking of Vehicles

Section 26. As used in this Chapter the word "parking" shall mean allowing a vehicle to stand for a period longer than five minutes.

Section 27. No vehicle shall be parked within six feet of any hydrant.

Section 28. Parking on Woodlawn Avenue from Tyler Street to Kellogg Street, except on the east side thereof, is prohibited.

Section 29. No vehicle shall be parked for more than fifteen minutes in front of any theatre or bank.

Section 30. On and after the first day of April until and including the last day of December in each year, on that portion of North Street lying between its intersection with West Street and Maplewood Avenue no vehicle shall be parked longer than one hour continuously in the same place between ten A. M. and six P. M. on any day except Saturday. On Saturday the foregoing provision shall apply between ten A. M. and nine P. M.

Section 31. No vehicle shall be parked on the north side, nor longer than one hour continuously on the south side, on that portion of Fenn Street lying between First Street and North Street between the hours of ten A. M. and six P. M.

Section 32. No vehicle shall be parked on Dunham Street or School Street. No vehicle shall be parked on the east side of Allen Street, nor longer than thirty minutes continuously on the west side thereof.

Section 33. There shall be no parking on the north side of West Street within twenty-five feet of the corner of North Street.

Section 34. The provisions of the four preceding sections shall not apply to Physicians' automobiles parked by them during their office hours, but this provision shall not apply unless the physician's automobile is marked with a conventional symbol or sign so that it may be identified as such.

Section 35. All vehicles parked on North and West Streets shall be parked at an angle of forty-five degrees to the curb facing in the direction of traffic with the rear of such vehicles adjacent to the curb, except on that portion of the north side of West Street lying between North Street and Clapp Avenue, where vehicles shall be parked at an angle of forty-five degrees facing the curb and adjacent thereto. All vehicles parked on Bank Row shall be parked at right-angles to the curb with the two rear wheels adjacent to the curb. All vehicles parked on East Street between North Street and Allen Streets shall be parked at right-angles to the curb with the two rear wheels adjacent to the curb. On all other streets, ways and lanes, vehicles shall be parked parallel to and adjacent to the curb facing in the direction of traffic and not less than two feet from the nearest vehicle.

Section 36. All vehicles are prohibited from parking opposite aisles of safety.

Section 37. No vehicle shall be permitted to stand on any protected crossing.

Section 38. All vehicles are prohibited from parking within fifteen feet of the corner of any street, alley or lane.

Section 39. No vehicle shall be parked in the following locations:

On Renne Avenue.

On the north side of Linden Street from North Street to Seymour Street.

On the east side of Francis Avenue from Columbus Avenue to Summer Street.

On the north side of Columbus Avenue from North Street westerly to Francis Avenue.

On the south side of Eagle Street.

On that portion of the north side of Union Street lying between North Street and Northrup Street.

On the north side of Melville Street.

On the north side of Maplewood Avenue between First Street and North Street.

On the south side of Taconic Street from South Street to Wendell Avenue.

On the north side of Elm Street opposite the park at the junction of Elm, High and Chickering Streets to and including the river bridge.

On First Street from a point eighty feet south of the railroad bridge north to Melville Street.

On the north side of Tyler Street from Curtis Terrace to Woodlawn Avenue.

On the south side of Tyler Street from Forest Place to a point two hundred feet westerly of said Forest Place.

On West Housatonic Street for a distance of one hundred feet westerly of South Street.

On West Housatonic Street from a distance of one hundred feet easterly of the river bridge.

On the north side of East Housatonic Street from South Street to Wendell Avenue.

Section 40. Parking, except as herein otherwise limited in this Chapter, shall be limited to one hour in the following locations.

South side of West Housatonic Street.

South side of East Housatonic Street.

Both sides of West Street.

Both sides of North Street from West Street to Maplewood Avenue.

North side of Taconic Street from South Street to Wendell Avenue.

South side of Bank Row.

West side of Plunkett Street, West side of Parker Street, West side of Forest Place—from Tyler Street to Kellogg Street.

North side of Eagle Street.

Section 41. All vehicles are prohibited from parking all night on any paved street.

Section 42. Owners, managers and proprietors of automobile garages or automobile salesrooms are prohibited from using any public street for the purpose of making repairs on or of the washing of automobiles. Such owners, managers and proprietors shall be permitted to park automobiles in their control or custody, only in front of their own property, and no such automobiles are to be parked on sidewalks or the tree lines of streets on which such garages or salesrooms are situated.

Section 43. There shall be no parking between "No Parking" signs wherever such signs may be placed by order of the Police Department.

### Signs and Signals

Section 44. Traffic may be controlled by means of electric light signals, a red light signifying "stop"; a green light signifying "go" for vehicular traffic. When both an amber and red light show simultaneously it signifies "go" for pedestrians. No pedestrian shall cross a street at a crossing where an electric signal traffic operates an amber light unless both the amber and red lights indicating "go" are showing.

Section 45. Electric traffic signals shall be maintained at such points as the Board of Aldermen, upon recommendation of the Police Department, shall order.

Section 46. The placing, erection and maintenance of traffic and parking signs of every description shall be under the regulation and supervision of the board of public works, subject to the control of the board of aldermen, which, in exercising such control, may request recommendations and suggestions from the chief of police.

Section 47. The driver or person having charge of any vehicle shall stop whenever ordered so to do by a police officer, and having done so shall not proceed until he receives a signal so to do from such police officer.

Section 48. In slowing up or stopping a vehicle, a signal of the intention to slow up or stop shall always be given by some occupant of the vehicle to those behind, by raising the whip or hand vertically, or by extending the arm horizontally.

Section 49. At crossings or street intersections where police officers are stationed, pedestrians must stop when directed to do so by a police officer or when signalled to do so by a mechanical device for the purpose of regulating traffic.

Section 50. All electric traffic signals shall be operated from 7.00 A. M. to 11 P. M.

#### Protected Crossings and One-Way Streets

Section 51. One-way streets are established as follows:

Eagle Street, traffic moving easterly.

Dunham Street, traffic moving easterly.

School Street, traffic moving westerly.

Church Street, traffic moving westerly from South Street to Center Street.

Renne Avenue, traffic moving northerly.

Boylston Street, traffic moving westerly from South Street to Elizabeth Street.

Burbank Street, traffic moving easterly from North Street to First Street.

Morton Place, traffic moving westerly.

Section 52. All traffic entering West Housatonic Street from Henry Avenue shall come to a complete stop before entering said West Housatonic Street.

Section 53. All traffic entering First Street from Melville, Federal, Eagle or Lincoln Streets shall come to a complete stop before entering said First Street.

Section 54. Vehicles shall be parked with both rear wheels adjacent to the curb on that portion of the west side of South Street lying next southerly of a point in the west line of said South Street fifty-seven feet in a southerly direction from the point of the intersection of the south line of West Street and the west line of South Street, for a distance of one hundred twenty feet; and no vehicles shall be parked on that portion of the west side of South Street lying just southerly of the intersection of the southerly line of West Street and the westerly line of South Street for a distance of fifty-seven feet.

Section 55. Vehicles proceeding in a westerly direction on East Street shall enter North Street on the north side of City Hall Park and no vehicles shall proceed in an easterly direction on the said north side of said Park. Vehicles turning into South Street from East Street shall pass to the left of the traffic button at the intersection of North and West Streets.

Section 56. Vehicles turning into North Street from West Street shall pass to the left of the traffic button at the intersection of said streets.

Section 57. No vehicles proceeding in a westerly direction on East Street shall enter South Street on the southerly side of City Hall Park or Bank Row. All vehicles on Bank Row shall move in an easterly direction.

Section 58. A protected crossing for pedestrian traffic is a crossing designated and defined by painted lines on the street, consisting of two yellow stripes, four inches wide—eight feet apart, from curb to curb. Crossings at all intersections of streets where traffic is directed by a police officer or by a mechanical device shall also be considered protected crossings for pedestrians.

Section 59. Opposite each end of aisles of safety, parallel to and adjacent to the curb, shall be painted a rectangle in yellow stripes four inches wide, in which one automobile may be parked parallel to said curb.

Section 60. Drivers of vehicles entering a protected crossing shall slow down and obey orders of traffic officers or the signals of mechanical devices.

Section 61. The board of public works shall have the supervision of the painting of protected crossings, and it shall be their duty to see that such crossings if designated by painted stripes are at all times clearly defined.

### **Exemption of Certain Vehicles**

Section 62. Ambulances, police or emergency repair vehicles and United States mail vehicles shall have the right of way in any street and through any procession.

Section 63. Vehicles of the fire department shall have the right of way in any street and through any procession while answering an alarm or while returning to the fire stations during the progress of a fire.

Section 64. Nothing contained in sections two, seven, eight, nine, ten, fourteen, fifteen, eighteen, nineteen, twenty, twenty-one, twenty-two and twenty-three shall apply to the apparatus, motor vehicles or wagons of the fire and police departments, ambulances, emergency repair wagons of street railways, and vehicles carrying United States mail.

### **General Powers and Duties of the Police Department**

Section 65. The police department shall have all the powers and duties in relation to the management of vehicular traffic.

Section 66. During fires or parades, or in time of emergency, streets may be temporarily closed and traffic diverted by the chief of police.

Section 67. The police department shall cause to be posted in all public stables and garages copies of so much of this chapter as relates to the operation of vehicles through the public streets, and shall also maintain a sufficient supply of such copies at its headquarters and issue them without charge on application.

### **Penalty**

Section 68. Whoever violates any of the provisions of this chapter shall be punished by a fine of not more than twenty dollars for each offence.

**SAFETY COMMANDS****Be Considerate**

Be liberal toward others using the street.

**Go Slow**

Approaching children. They do the unexpected thing.

Passing vehicles.

Around corners.

Approaching cross walks.

**Stop**

Behind street cars taking on or discharging passengers.

**Look Ahead**

And keep on the alert for intersecting traffic.

Use tire chains on wet and slippery pavements.

Better be careful than sorry.

---

**SAFETY DON'TS**

Don't run fast into or across main highways.

Don't take blind curves too fast.

Don't pass street cars when passengers are boarding or leaving.

Don't forget that a car or a person may be just around the turn.

Don't forget that the other driver may be reckless or drunk.

Don't fail to look out for pedestrians.

Don't forget that children dash out suddenly and unexpectedly.

Don't take chances.

Don't drive into an uncertainty.

**POLICE SIGNAL BOXES****Circuit No. 1**

- 13 East Housatonic and Appleton Avenue.
- 14 Newell and Elm Streets.
- 142 Fourth and Curtiss Streets.
- 143 Woodlawn Avenue and Tyler Street.
- 15 Fenn and Fourth Streets.

**Circuit No. 2**

- 22 North and Burbank Streets.
- 25 Wahconah Street.

**Circuit No. 3**

- 31 Summer Street near Burns Building.
- 33 Columbus Avenue, near Daniels Avenue.
- 34 West and John Streets.
- 35 Linden Street and Dewey Avenue.

**Circuit No. 4**

- 41 North and Fenn Streets.
- 42 Depot and McKay Streets.
- 43 West Street opposite Clapp Avenue.
- 44 Union Depot.
- 45 South Street opposite Church Street.
- 421 West Housatonic and Beech Grove Avenue.

**OFFICERS' ROUTES****Post 1**

From North Street west to Union Railroad Station, all blocks facing west street to be looked over, front and rear. When Post 3 Vacant go as far as Guilds Office, Clapp Avenue. When Post 5 Vacant go as far as Pierce Coal Office; ringing time 10 minutes to the hour.

**Post 2**

West side of North Street from Market Street to and including Pittsfield Coal Gas Co.'s Building, rear of blocks under pass of Kresge block to Berkshire Life Building, Officer on post also carries key to the Kendall block for the purpose of looking over roofs of these blocks, from front door of Agrl. Nat. Bank between North and Allen Streets to East Street, East side of Allen Street, Park and front and rear of all buildings facing Bank Row, ringing time 15 minutes after the hour.

**Post 3**

West side of North Street from Morton place to rear of buildings facing West Street, Morton place, Depot Street, Liberty and McKay Streets, Clapp Ave. and Freight house; ringing time 8 minutes of the hour.

**Post 4**

From Market Street on west side of North Street to Columbus Ave. front and rear of all blocks, Eagle Street to Renne Ave. to Fenn Street and from North Street to Renne Ave. front and rear of all blocks, but not in rear of blocks on West side of North Street; ringing time 6 minutes of the hour.

**Post 5**

West side of North Street from Columbus Ave. to Summer Street and Columbus Ave. from North Street to Francis Ave., south side of Summer Street from North Street to Armory, front and rear of all blocks, East side of North Street from bridge to Greek American fruit store, front and rear of all blocks, rear of blocks from Greek American fruit store to Melville Street including rear of Boys' Club; goes to Francis Ave. on Summer Street on account Biscuit Company; ringing time 13 minutes of the hour.

**Post 6**

West side of North Street from Summer to Bradford Streets; north side of Summer Street, West from North Street to Yon Bros'. Block; Union Street, west to Northrup Street, front and rear of all blocks; east side of North Street from Greek American fruit store to St. Joseph's Church; Melville Street east from North Street to F. M. T. A. building, front and rear of all blocks; cover Church property and Coty Vulcanizing Shop; ringing time 10 minutes after the hour.

**Maplewood Post**

North Street from St. Joseph's Church to Weller Ave., opposite south entrance to Stephens' place; from Junction of North Street and First Street to Orchard Street school, over Orchard Street to North Street; Kent and Madison Aves., as far West as Linden Street; front and rear of all blocks East and West side of North Street from Bradford Street, North to car barn; Park Street, South to Linden Street; Seymour Street and Turner Ave.; ringing time 40 minutes after the hour.

**Wahconah Street**

From Park Street north and stay most of the time between Seymour Street and P. P. Curtin store; this includes all streets either side to North and Wahconah Streets; ringing time 25 minutes of the hour.

**Northwest Side**

North of Columbus Ave. from Francis Ave. to Onota Street inclusive; Danforth Ave. and Francis Ave., west to Pacific Street from corner of Onota Street and Columbus Ave. to Lake Ave. (north); ringing time 21 minutes of the hour.

**Southwest Side**

South from Columbus Ave. to B. & A. R. R. tracks and West from Francis Ave. to Onota Street; pay special attention to Jordan Ave., Mill Street, West Court and entrance to Railroad station off Francis Ave., Gamwell Court and Crippled Children's Home; ringing time 18 minutes of the hour.

### Ward Five

West of Center and Elizabeth Streets, to N. Y., N. H. & H. R. R. tracks on South, North to New West Street and West to West Pittsfield; four nights a week between 9 and 11 o'clock take electric car to West Pittsfield and remain over one hour. Lower West Street from 10.45 to 11.00 o'clock, take last car to West Pittsfield nightly; New West Street and Center Street; ringing time 20 minutes after the hour.

### South Street

East Street to Pomeroy Ave. to corner Pomeroy Ave. and Crofut Street, over Crofut Street to Elizabeth Street to W. Housatonic Street from Art Museum to South Street river bridge; ringing time 25 minutes past the hour.

### Ward Four

Pomeroy Ave. to East Street, East Street to Holmes Road, South to Dawes Ave. north to Corner Pomeroy Ave., Meadow Lane and part of Newell Street; ringing time 17 minutes of the hour.

*Ward Four East*—Elm St. River Bridge and all side streets to William St. and South to Dawes Ave.; ringing time 17 minutes of the hour.

*Ward Four West*—Everything west of Elm St., River Bridge to Pomeroy Ave., south to Crofut St.; ringing time 17 minutes of the hour.

### Fenn Street

North of East Street to corner of Elm and East Streets, East Street north to Fenn Street inclusive, from Pearl Street down Fenn Street over Third Street to railroad tracks and East Street to Watering tub on East Street; responsible for First and Second Streets when other officer is off; ringing time 15 minutes of the hour.

### First and Second Streets

North of Fenn Street, to Burbank Street, Pearl and Eagle Streets, East to Second Street, also Common and look over blocks on Eagle Street, east Renne Ave., Ride the mail at 7.30 and 10.45 p. m.; no Box to ring, reports at station house on the hour.

### Morningside

From Brown Street, west to Second Street and from Tyler Street, south to B. & A. R. R. tracks, and Co-op. Coal yard and office, also Grove and Pine Streets to Springside Park; ringing time 20 minutes of the hour.

### General Electric Post

Brown Street, east to Benedict Road, and Springside Ave. south to lower East Street, including G. E. Works; ringing time 30 minutes past the hour.

## PONTOOSUC DISTRICT

### Route Number 1

#### *Ford Car Number 1*

Route begins Pecks' Road, Russell School, Russell Mill, Pecks' lower Mill, Berkshire Woolen Co. Stores, etc. End of the car line. Stop at Hancock and Pecks' Road. Never drive up Hancock Road toward Pontoosuc Lake.

Turn around, Pecks' Road, Wahconah St. north on Wahconah St. Bel Air Mill, Wilson Manufacturing Co. Stores junction of Wilson St. and Wahconah St. and North St. School at Pontoosuc. Pontoosuc Mills. Turn to the left at Hancock Road, Farview over to the Golf Club, back down Hancock Road through road that leads to cottages at Lake Shore, past Miss Rockwells' Hotel, back to Hancock Road, up North St. past the car station, Stores, Gas Station, Boat Club Property, Y. M. C. A. Broadway, over Broadway north to Gorton St. down Gorton St. to the end of the City Line. Lyon's Beach, then drive back down North St. upper North St. to Weller Ave.

Continue on to Springside Park. Look this park over at least three times a night.

The pass keys to the Gates of the Wilson Mill are offered for the use of the Officer on the Route in reporting to the Station, etc.

## COLTSVILLE DISTRICT

### (Junction and East Pittsfield)

#### Route Number 2

Route starts Benedict Road and Dalton Ave. East on Dalton Ave. to Coltsville. All stores, Hotels, Gasoline Station on to Government Mill to the Pittsfield-Dalton

Line. Back to the Berkshire Road to the Pittsfield-Lanesboro Line. Back thru Coltsville, Junction, Dalton Road to East St. to Newell St. Drive thru Lakewood back to Newell St. Hibbard School and remember the Nugent School. Stores, etc. at the Junction and Lakewood. Newell St. to Meadow Lane. Elm St., Holmes Road to Pomeroy Ave. Pomeroy Ave. to the River Bridge. Appleton Ave. to William St. to Elm St.

Pay particular attention to the Merle Graves Estate, Mrs. James Wilsons' Estate. Elm St. Meadow Lane back to Coltsville.

The heart of your district is the Junction and Lakewood.

## SPECIAL ORDERS FOR PATROLLING DISTRICTS

### No. 1 and No. 2

Autos to contain Fire Extinguisher, Automatic Riot Gun, Ropes, First Aid Equipment.

Telephone to Police Headquarters, every two hours. You are to keep a written list of stolen automobiles. You are to note the makes and types of all cars. You are to pay particular attention to all stores the doors, windows etc., Gasoline Stations, Empty houses that are in your District.

You are to regulate Traffic which is very important, Lights, Brakes etc. to be inspected. You are to break up all petting parties, standing autos, etc.

You are absolutely to be always in Uniform. At no time must you remove your hat or badge. You are to pick up no one in your car unless a person is under arrest. You are to watch out particularly for wrecks and to notify the Station of anything that is suspicious to you. You are to follow suspicious cars or crowds in Taxis. You are to watch for suspicious places. You are to pay particular attention to cars where you know they are putting liquor and don't take a chance on them.

When you suspect that you are following a stolen car, be sure to be clever and use your head. At any time, it is always easier to cover a row of men with your shot gun or anybody breaking into a store. The mere fact that you use the shot gun will put the fear of God in their hearts. After you have once ordered them to stop, tell them that you are a Police Officer, so and so speaking, and if you do shoot, shoot to kill.

Pittsfield Highways must be as safe for travel as other streets.

Be firm in your orders, be polite and courteous but

### ORDERS ARE ORDERS

You are responsible for your car. See that it is oiled, has gas, oil and water.

Roll Call 6.50 P. M. sharp, Leave station 7.00 P. M. sharp. Answer Roll Call at 3.00 A. M. You will get your instructions and orders from your Sergeant.

## MOTOR CYCLE SQUAD

### Route 1

Wahconah St., Pecks Road, Pontoosuc Lake to Lanesboro.

Telephone to Office once an hour and report every other hour personally. First: from Tyler to North St. and Weller Ave.

To take care of Russell School and the Pontoosuc School every other day. To Police Pontoosuc Lake and Onota Lake.

### Route 2

City Hall Park, north to North and Wahconah St., Tyler St. to the Dalton Line, Lanesboro Line, on Berkshire Road. Kellogg Street Traffic at the General Electric Gate or at Tyler and Woodlawn Ave. Care of Crane School noon and afternoon. To Police Coltsville.

### Route 3

East Street to the General Electric Co. Elm Street to end of Pavement. South St. to Lenox Line. West Housatonic St. to Hancock Line. Richmond Road to Richmond Line. To Police Pomeroy School and Stearns-ville School. First St. from East to Tyler St.

**SPECIAL ORDERS**

No Days off on Sunday, Saturday or Holidays.

Each Officer to alternate Sunday on different Routes. No. 1 to 2, 2 to 3 and 3 to 1.

You are responsible for your Motorcycle. You shall buy nothing without a requisition.

Lieut. Shepardson will aid and advise you regarding your machine.

On rainy days when it is impossible to ride, you shall clean, oil and repair your machines. Fred Cloutier will advise you.

Special Orders have been left with Cloutier in reference to work to be done.

Hours from 11.00 A. M. to 7.00 P. M.

Saturday to 9.00 P. M.

Officer Naughton to handle traffic Saturday 7.00 to 9.00 P. M. North St. Officer Volin foot traffic, Berkshire Life or the Signal Light. Other Motorcycle to patrol, Tyler, South, North and First Sts.

## ROSTER OF THE POLICE DEPARTMENT

### CHIEF

John L. Sullivan

### CAPTAIN

John H. Hines

### INSPECTOR

Daniel J. McColgan

### LIEUTENANT

Jedediah N. Shepardson

### SERGEANTS

Stephen W. Monks

William J. Keegan

Richard B. Rock

### MATRON

Annie M. Osborne

### CHAUFFEURS

William B. Kirtland

Leo P. Sullivan

Glenn H. Bond

### PATROLMEN

Henchel Stubbs

Francis Dwyer

Peter M. Lamore

Joseph J. Kirvin

William P. Lasch

Thomas J. E. Buckley

William E. Dunn

Martin Fahey

Dennis O'Leary

Albert E. Haskins

John J. O'Connor

Fred Harrington

John A. Blair

Walter Butterly

Robert Boyde

Thomas V. Broderick

John B. Reardon

Joseph P. Kondy

John D. McNaughton

John R. Meacham

William P. McCormick

Andrew J. Miller

Daniel Dunn

Michael J. Horrigan

William H. Ford

Frank Connors

Arthur E. Croughwell

Arthur J. Fields

Charles A. Barry

Edward F. McDermot

R. Lawrence Naughton

Charles C. Kelly

Thomas E. Maxwell

Robert E. Clarke

Benjamin M. Horton

Joseph Walsh

Thomas F. Hall

Frank Carlon

Herbert A. Volin

Frank Rhodes

Alfredo P. Morano

Louis V. Martineau

Rufus C. Murray

Camille Marcel

Peter O. Ano

Merton Vincent

James F. Grady

Stanley Danford

Michael F. Callahan

Francis Hughes

## RESERVE OFFICERS

Charles Ellsworth  
 Joseph Martineau  
 Leon Darey  
 Charles Calnan  
 Medos Discoe

Royal McGuirt  
 William Marcel  
 Raymond Mundy  
 Adrian Coty  
 George Murphy

## RESERVE CHAUFFEUR

Joseph McLaughlin

SUPT FIRE ALARM AND POLICE SIGNAL  
SYSTEMS

George Cummings—Pro-Tem

## RETIRED OFFICERS

Ex-Chief William G. White  
 Michael Fahey

William Tobin  
 William Marshall

## FIRE ALARM BOXES

## No.

2. Fire out or under control
4. Taconic Mill, James and E. H. Wilson (private)
5. Bel Air Mill (private)
6. Pontoosuc Woolen Mfg. Co. mill (private)
7. S. N. & C. Russell Mfg. Co. mill (private)
8. Berkshire Woolen and Worsted Co. (private)
9. Wahconah St., near Briggs Ave.
12. East Housatonic St., cor. Chickering St.
13. Pomeroy Ave., cor. Broad St.
14. South St., near George St.
15. East St., between Willis and Second Sts.
16. East St., cor. Fourth St.
17. Appleton Ave., cor. East Housatonic St.
18. Dawes Ave. and Deming St.
19. Elm St., cor. Newell St.
21. Woodleigh Ave., cor. South Merriam St.
22. N. Y. N. H. & H. roundhouse (private)
23. South Church St., cor. Hulburt St.
24. South St., cor. East Housatonic St.
25. West Housatonic St., cor. Beech Grove Ave.
26. Mill St., and Hawthorne Ave.
27. West St. cor. New West St.
28. South St., cor. West St.
29. Elizabeth St., cor. Buel St.
31. Linden St., cor. Dewey Ave.
32. Columbus Ave., and John St.
33. King St., and Von Nida Ave.
34. West St., and Dewey Ave.
35. Depot St., cor. McKay St.
36. Columbus Ave., cor. Daniels Ave.
37. Bradford St., cor. Francis Ave.
38. North St., cor. Burbank St.
39. North St., cor. Maplewood Ave.
41. North St., cor. School St.
42. North St., opposite American House.
43. Fenn St., cor. Pearl St.
45. Fenn and Fourth St.
46. Wellington Ave. cor. Lincoln St.

47. Brown St., cor. Curtis St.
48. Burbank St., and Spring St.
49. Tyler St., cor. Woodlawn Ave.
52. Second St., cor. Lake St.
53. Berkshire St. R. Co., power house
54. Lower East St., beyond Silver Lake.
55. Wahconah St., cor. Pontoosuc Ave.
56. East St., near Pittsfield Coal Gas Co.
57. Longview and Parkside Ave.
58. School House, Junction.
62. Seymour St., corner Kent Ave.
63. Wahconah St., near Wilson mill.
64. North St., and Pontoosuc Ave.
65. Wilson and Mohegan Sts.
71. Kinney Worsted Yarn Co. (private)
72. Peck's Road beyond Lower mill.
73. Peck's Road and Lake Avenue.
75. House of Mercy (private).
82. Church St., cor. Goodrich St.
84. Museum, South St.
85. Berkshire County Home for Aged Women (private)
92. Hillcrest Hospital (private).
131. Wendell Ave., and Broad St.
132. East Housatonic St., cor. Bartlett Ave.
142. South and Taylor Sts.
143. South St., cor. Cole Ave.
144. South St., top Howard's Hill
145. Crofut St.
146. Pomeroy Ave., and Noblehurst Ave.
147. Pomeroy and Kennilworth St.
151. St. Luke's Hospital
155. Fenn and East Sts.
181. Dawes Ave. and Arlington St.
182. Dawes Ave. cor. Livingston Ave.
183. Holmes Road opposite Marion Ave.
191. Elm St., opp. Holmes Rd.
192. Malcolm and Stratford Ave.
193. Cor. Pollock Ave. and Malcolm Ave.
194. Elm St., and Marcella Ave.
195. Newell St., at Hibbard School
213. Tillotson's Mill, West Housatonic St.
214. Conant Store, cor. Lebanon Ave.
215. End West Pittsfield Car Line.

- 216. Tuberculosis Camp, W. Pittsfield (private).
- 233. Eaton, Crane & Pike Co., factory box (private).
- 246. Center St., cor. Worthington St.
- 312. Madison Ave., cor. Francis Ave.
- 313. Linden Street, Tucker School.
- 321. Linden St., near Terrace Ave.
- 324. Onota St., opposite View St.
- 325. McArthur St.
- 334. Division St., cor. Robbins Ave.
- 341. West St., beyond Briggs Hill
- 342. Corner Onota and West Sts.
- 361. Columbus Ave., opp. Berkshire Lumber Co.
- 362. Prospect St. and Robbins Ave.
- 371. Summer St.
- 372. Cor. North and Union Sts.
- 391. Maplewood Ave., cor. First St.
- 421. Glenwood Ave., cor. Stoddard Ave.
- 422. Orchard St., cor. First St.
- 423. Tyler and Myrtle Sts.
- 424. First St., and Melville St.
- 425. Fenn St., cor. Second St.
- 426. Lincoln St., and Fourth St.
- 427. Hamlin and Second Sts.
- 431. Briggs Ave. bet. Weller and Pontoosuc Aves.
- 432. North St., cor. Springside Ave.
- 433. North St., on High Road.
- 434. Lenox Ave., cor. Fairview Ave.
- 435. Corner Weller and Lenox Avenues.
- 436. Corner Lenox and Pontoosuc Avenues.
- 451. Tillotson's Silver Lake Mill (private).
- 452. Dalton Ave., cor. Harvard St.
- 455. Dalton Ave., Coltsville.
- 491. Cor. Brown and Tyler Sts.
- 492. Parker St., cor. Draper Ave.
- 493. Springside and Perrine Avenues.

---

**No School**—Six blasts at 7.45 a. m., and 12.45 m.

**Militia Call**—Ten blasts.

**Second Alarm**—One blast and box repeated.

**In Calling Fire Department by Telephone**, whether line is busy or not, just say "Fire Department, Emergency."

## STREETS AND AVENUES

**ABBOTT**, from 818 North easterly  
**ABERDEEN ROAD**, from Cole av southerly  
**ACORN**, from 41 Lake av south to Warner  
     12 View      South av  
**ADAM**, from 156 First easterly to 64 Second  
**ADELAIDE AV**, from 450 Elm south to Williams  
**ADELL**, from Highland av west off Peck's road  
**ALBERMARLE ROAD**, from West Housatonic opp Mohawk southerly and westerly to Greendale  
**ALCOVE**, from 309 Wahconah westerly  
     27 Curtin av      Maloney st  
     39 Russell lane  
**ALDEN**, from 335 Springside av to Park Terrace  
**ALFORD**, from Stevens to Kearney av  
**ALLEN**, from 53 East north to 54 Fenn  
     45 School      56 Dunham  
**ALLEN GATE AV**, from Dalton av north on Allen Farm  
**ALLESSIO**, from 40 Parkside av south to Hope  
**ALMA**, from Plumb to Stanton off Holmes rd  
**ALMON AV**, from Clarkson av northwest to Hall av n Lebanon av  
**ALTIMONT**, from Egremont av east  
**AMBOY**, from Lathers to Aston off Holmes rd  
**AMES AV**, from Elmer av to Parker av off Holmes rd  
**AMHERST**, from Ventura av west to Longview Terrace  
**ANDREWS**, northeast side Pontoosuc Lake  
**APPLETON AV**, from 184 East south to Dawes av  
     47 Guilds place  
     86 East Housatonic  
     177 Deming  
     193 Dawes av  
**ARCH**, from Radcliffe av to Hope n Newell  
**AREO**, from Egremont av easterly

**ARGYLE ROAD**, northerly from Aberdeen rd to Cole av  
**ARLINGTON**, from 146 Dawes av south to Williams  
**ARTHUR**, from Longfellow av bey Knox, southerly to Dorchester av  
**ASHLAND**, from Watson north on old Fair Grounds tract  
**ASHLEY**, from 99 Newell northwest to Hathaway  
**ASTON AV**, from Dover north off Holmes rd  
**ATLANTIC**, from 303 Linden near Summit av southerly  
**ATMER AV**, off Holmes rd near Lenox line  
**ATWOOD AV**, from 75 Henry av  
**AUDUBON**, from 250 Lebanon av  
**AUTUMN**, from 1055 North westerly to Lenox av bey Fairview av  
**AVON PLACE**, from 133 Second westerly to Common  
**BACKMAN**, from 441 West south to B. & A. R. R.  
**BAKER AV**, from Clarkson av northwest to Hall av n Lebanon av  
**BAKER**, east side Pontoosuc Lake  
**BALLARD**, Crane av south Cromwell av  
**BANK ROW**, south side of Park Square from 27 South to 54 East  
**BARKER AV**, from Richmond Road northwest and north to Barkerville cross road and Depot, West Pittsfield  
**BARKER AV EXT**, from Barker av west and north to Barker av, West Pittsfield  
**BARKERVILLE CROSS RD**, from Lebanon av east and southeast to Barkerville upper rd  
**BARKERVILLE**, lower road from junction West Housatonic and Barkerville upper road southwest to Tillotsons, Stearnsville, Lower Barkerville and West Pittsfield

- BARKERVILLE upper road  
from W. Housatonic near  
Hampshire southwest to Bar-  
ker av  
South Mountain rd  
Tamarack road
- BARTLETT AV, from 98 East  
south to Crofut  
90 East Housatonic  
116 Taconic  
166 Broad
- BAY AV, from Plumb to Elmer  
off Holmes rd
- BAY STATE ROAD, from 344  
South, westerly
- BEACON AV, from Hancock  
rd southerly near Pontoosuc
- BECKET, from Brombach to  
Highland av off Peck's rd
- BEECH GROVE AV, from 148  
West Housatonic west to  
Brenton terrace
- BEECHWOOD, off Garfield av  
southerly
- BEL AIR AV, from 290 Wah-  
conah to 344 Wahconah
- BELMONT, from Longfellow  
av bey Spencer southerly
- BELVIDERE AV, from 285  
Elm northerly
- BELLEVIEW, from North, east-  
erly near Pontoosuc Lake
- BENEDICT ROAD, from Dal-  
ton road at Peck's bridge  
north to Crane av  
Tyler Dalton av
- BENTLEY TERRACE, from  
50 Briggs av easterly
- BERKLEY, from Watson  
north on old Fair Grounds  
tract
- BERKSHIRE AV, from North  
near Cromwell av easterly
- BISHOP PARKWAY, from  
200 Dawes av south to Wil-  
liam
- BOICE, Newell near Meadow  
Lane easterly to Sibley
- BOOTH PLACE, from 95 Sey-  
mour west
- BOULEVARD, from Fourth  
around Silver Lake to East
- BOYLSTON, from 316 South  
westerly to Elizabeth
- BRADFORD, from 385 North  
west to 180 Dewey av  
43 Northrup  
208 Francis av  
236 Daniels av
- 260 Robbins av  
Dewey av
- BRATTLE, from Hancock rd  
southerly near Pontoosuc  
Lake
- BRENTON TERRACE, from  
188 West Housatonic north  
to Oxford
- BRICK HOUSE ROAD, from  
Cascade west and northwest  
to Mountain Road
- BRIGGS AV, from 138 Wah-  
conah north to Pontoosuc av  
4 Washington av  
19 Richmond av  
26 Weller av  
50 Bentley Terrace  
St. Charles Place
- BRIGHTON AV, from Dalton  
av on Allen Tract
- BRITTON, from 66 Woodleigh  
av north to B. & A. R. R.
- BROAD, from 221 South east  
to 168 Pomeroy av  
35 Wendell av  
57 Bartlett av
- BROAD VIEW TERRACE,  
from 200 Brown to Benedict  
road
- BROADWAY, from 1564  
North easterly on Lake View  
Ter.
- BROMBACH, from 446 Peck's  
rd north
- BROOK, from W. Housa-  
tonic near end Woodleigh av  
northerly n Tillotsons
- BROOKLINE AV, from Han-  
cock rd southerly
- BROOKS AV, from McAllister  
north near Peck's rd
- BROWN, from 51 Curtis north  
to 192 Tyler and beyond
- BRUNO, from Highland av  
east
- BRUNSWICK, from Pomeroy  
av bey High, south
- BRYAN, from Crane av south  
Cromwell av
- BRYANT, from 205 Lebanon  
av westerly
- BUCHAN, from 90 So. Onota  
westerly to Euclid av
- BUCKINGHAM, from Newell  
av north near 600 East
- BUEL, from 242 South west  
to Elizabeth
- BURBANK, from 708 North  
east to 182 Tyler

21 First  
 85 Second  
 131 Cherry  
 170 Spring  
 194 Winter  
**BURBANK PLACE**, from 61  
 North west to 62 McKay  
**BURKE AV**, from 1164 North  
 easterly  
**BURNS**, from Highland av east  
**CALEDONIA**, from 30 High  
 southwesterly to Dawes av  
**CALUMET**, from 31 Wilson  
 south to Linn  
**CALVIN COURT**, from 35  
 South easterly  
**CAMPBELL**, from 203 Wah-  
 conah to Onota  
 King  
**CANAL AV**, from 194 Wah-  
 conah north  
**CAPRI TERRACE**, from 519  
 Fenn north to Silver Lake  
**CARDINAL**, from Kearney av  
 west to Toronita av n Peck's  
 rd  
**CAROLINE**, from Oswald west  
 to 892 West Housatonic  
**CARSON PLACE**, from 346  
 North easterly  
**CASCADE**, from 629 Churchill  
 west and north  
**CEDAR**, from 37 Harris east  
 to Holly  
**CENTER**, from 19 New West  
 junction West, south to 62  
 West Housatonic  
 42 Church  
 64 South Church  
 96 Worthington  
**CERAMIC AV**, from 400 Dal-  
 ton av n Junction, south to  
 Dalton rd  
**CHARLES**, from 789 North  
 westerly to 74 Wahconah  
**CHATHAM HILL**, on proper-  
 ty of Pontoosuc Woolen Co.  
 north to New road  
**CHELSEA**, east-west end of  
 Ontario  
**CHERRY**, from B. & A. R. R.  
 property north to 134 Burbank  
 29 Lincoln  
 48 Maple  
 68 Willow  
**CHESHIRE ROAD**, (Colts-  
 ville), from junction of Dal-  
 ton road and Crane av north  
 to town line

**CHESTER**, from Noblehurst  
 southwest to Revilla ter  
**CHESTNUT**, from 215 Onota  
 west to Summit av  
**CHICKERING**, from junction  
 High and Elm, southerly,  
 East Housatonic Ex.  
 Harold  
**CHURCH**, from 104 South  
 west to 87 New West  
 33 Goodrich  
 61 Center  
**CHURCHILL**, from 1130 West  
 at schoolhouse north to town  
 line  
 Cascade  
 Peck's road  
 Hancock road  
**CIRCULAR AV**, from 15  
 Francis av to 83 Francis av  
 14 Robbins av  
 44 Division  
 73 Powers Place  
 94 Robbins av  
**CLAPP AV**, from 90 West  
 north to 67 Depot  
**CLARENDON**, from Watson  
 north on old Fair Grounds  
**CLARKS ROAD**, from Crane  
 northerly near North  
**CLARKSON AV**, from Doan  
 av northeast n Lebanon av  
**CLIFF AV**, from Appletree av  
 south and west to Lenox av  
**CLINTON AV**, from 198 South  
 southwest to 35 Elizabeth  
**COLE AV**, from 500 South  
 westerly  
**COLEMAN TER.**, from 127  
 Second westerly  
**COLT**—See View st  
**COLT ROAD**, from 301 South  
 opposite George easterly to  
 Pomeroy av  
**COLUMBUS AV**, from 205  
 North to 72 Onota  
 60 Hamilton 266 Robbins  
 88 Gamwell Ct. 298 Dewey  
 210 Francis av 338 John  
 242 Daniels av 351 So. John  
**COMMONWEALTH AV**, from  
 80 Elm south to William  
**CONCORD PARKWAY**, from  
 230 Dawes av south to Wil-  
 liam  
**CONGRESS**, from 72 Chicker-  
 ing westerly  
**CONNECTICUT AVE**, from  
 130 Benedict Road easterly

CONNECTICUT ROAD, from  
Hancock road south  
CONSTITUTION ROAD, off  
Hancock rd n Pontoosuc lake  
COOPER PARKWAY, from  
300 Holmes rd westerly  
COPLEY TERRACE, from  
206 East southerly  
COURTLAND, from 245  
Tyler north to Stoddard av  
COVE, from 286 East south  
CRAIGIE AV., north easterly  
from Albermarle Road  
CRANE AV, from 1170 North  
to Dalton av  
Bryan  
Ballard  
Lafayette  
Benedict Road  
Partridge Road  
Coltsville  
CRANE AV, near Dalton town  
line bey Government Mill  
CRESCENT, from 66 Francis  
av to 90 Francis av  
CROFUT, from 357 South east  
to 264 Pomeroy av  
CROMWELL AV, from 1160  
North near Crane av east  
CROSBY PLACE, from 231  
Fenn north  
CROSIER AV, from 27 Newell  
northerly  
CROSS ROAD, from Pembroke  
av south to Edison and west  
to Hope  
CRYSTAL, from 351 Onota  
west to Eighth  
CUMMINGS AV, westerly off  
Holmes rd bey Abbey Lodge  
CURLEW, from Kearney av  
west to Toronita av off Peck's  
rd  
CURTIN AV, from 27 Alcove  
south to Peck's road  
CURTIS, from 2 Spring east to  
1 Brown  
10 Fourth  
19 Winter  
CURTIS TERRACE, from 755  
Tyler north to Springside av  
DALTON AV, from junction of  
Tyler and Woodlawn av  
northeasterly to junction of  
old Dalton rd beyond to town  
line  
43 Westminster  
69 Harvard  
97 Dartmouth  
121 Benedict road

783 Cheshire road  
784 Dalton road  
DALTON ROAD, from 581  
East, north to Dalton av at  
Coltsville  
290 William Nugent  
School  
218 First  
244 Second  
256 Third  
Laurel  
Larch  
No. Adams Branch  
B. & A. R. R.  
Cheshire road  
DALTON DIV. ROAD, con-  
tinuation of Hubbard from  
East to Elm at town line  
DANFORTH AV, from 57  
Seymour w to 284 Dewey av  
59 Francis av  
81 Daniels av  
111 Robbins av  
DANIELS AV, from 242 Co-  
lumbus av north to 81 Dan-  
forth av  
43 Prospect  
52 Union  
77 Bradford  
111 Linden  
145 Madison av  
DANIELS AV EXT., continu-  
ation of Daniels av north  
DANTE, from Newell north  
to East  
DARTMOUTH, from 1109  
Tyler bey Harvard, northerly  
DAYTOONA AV, from Han-  
cock rd southerly  
DAVIS, from Watson northerly  
on Fair Grounds tract  
DAWES AV, from 93 Howard  
east to 246 Holmes rd  
11 Appleton av  
12 Dwight  
17 Deming  
27 Caledonia  
80 Paisley Terrace  
30 South Appleton av  
65 High  
Commonwealth av  
Boulevard  
146 Arlington  
156 Waverly  
Northumberland rd  
Stratford av  
Livingston av  
Edward av  
DAY, northerly 65 Newell to  
Housatonic river

DEAN PLACE, off Lake av  
 northerly  
 DEERING, from 341 West  
 south to B. & A. R. R.  
 DELANCY AV, from Dalton  
 av north on Allen tract  
 DELL, northeast side Pontoo-  
 suc Lake  
 DEMING, from 50 Elm south  
 to 17 Dawes av n river  
 160 East Housatonic  
 DEMONT AV, from 1106  
 North near Crane av, easterly  
 to Lafayette and bey  
 DEPOT, from 117 North west  
 to 98 Clapp av  
 24 Liberty 49 McKay  
 DEPOT, West Pittsfield, from  
 Lebanon av n B. & A. R. R.  
 south to Barker av  
 DEWEY AV, from 286 West  
 north to 129 Danforth av  
 40 Division  
 90 Columbus av  
 130 Southern av  
 142 Prospect  
 180 Bradford  
 220 Linden  
 241 Leidhold pl  
 258 Madison av  
 DEXTER, 465 Elm, northerly  
 on Pleasure Park tract  
 DICKINSON AV, from 265  
 Springside av to Broad View  
 Terrace  
 DILLON, from Marcella av  
 easterly on Pleasure Park  
 tract  
 DIVISION, from 37 Francis  
 av to 40 Dewey av  
 24 Robbins av 44 Circular av  
 DOAN AV, from Lebanon av  
 at Shaker Mill, westerly to  
 James av  
 DODGE, from 410 Elm opp  
 Pleasure Park, southerly  
 DORCHESTER AV, from 230  
 Newell bey Michigan, south  
 to Elm  
 Tampa  
 Superior  
 Erie  
 Arthur  
 Knox  
 DOVER, off Holmes road on  
 Parker tract  
 DOWSE PLACE, from High-  
 land av to Burke av  
 DRAPER AV, from 221 Spring-  
 side av to Broad View Terrace

DUNDEE ROAD, northerly  
 from Aberdeen Road to Cole  
 av  
 DUNHAM, from 94 North  
 easterly to 80 Fenn  
 56 Allen  
 DWIGHT, from 12 Dawes av  
 south  
 EAGLE, from junction Eagle  
 Square at Renne av easterly  
 to 93 First  
 40 Renne av 80 Pearl  
 EAGLE SQUARE, from 200  
 North, easterly to junction  
 Renne av and Eagle  
 EARL, from Cromwell av south  
 to Berkshire av  
 EAST, from Park Square east  
 to Dalton Town line  
 53 Allen  
 67 Wendell Av Ext  
 68 Wendell av  
 89 First  
 98 Bartlett av  
 113 Willis  
 118 Pomeroy av  
 151 Second  
 184 Appleton av  
 206 Copley Terrace  
 219 Fourth  
 230 Elm  
 263 Whipple  
 286 Cove  
 317 Fenn  
 370 Lyman Court  
 Ogden Court  
 Franklin Square  
 491 Woodlawn av  
 600 Newell  
 610 Chester  
 620 Buckingham  
 630 Hamilton  
 640 Lockwood  
 692 Fisce Place  
 698 Zeno  
 780 Parkside av  
 897 Dalton road  
 Hubbard av  
 Dalton Div. rd and  
 Town line  
 EAST ALFORD, from High-  
 land av east off Peck's road  
 EAST HOUSATONIC, from  
 143 South east to river  
 38 Wendell av  
 61 Bartlett av  
 88 Pomeroy av  
 118 Howard  
 149 Appleton av  
 165 Guilds pl

EAST HOUSATONIC EXTENSION, See Massachusetts av  
 EAST MILL, from 83 Henry av southerly  
 EASTPARK TERRACE, from 184 Brown easterly to Benedict road  
     Ensign av  
     Stanley av  
 EDGEWOOD ROAD, from 811 North west to Lenox av Cliff av  
 EDISON AV, from 300 Newell near Tennyson av, easterly  
 EDWARD AV, from 210 Elm bey Livingston av southerly to Dawes av  
     Malcolm av  
 EDWIN, from 89 West to Church  
 EGREMONT AV, from 400 Elm to William  
 EIGHT, from 80 Lake av north  
 ELBERON AV, from 172 Benedict road northeast  
 ELIZABETH, from 63 West Housatonic south to George and beyond  
     11 Noble  
     17 Reed  
     35 Clinton av  
     53 Henry av  
     79 Buel  
     101 George  
     122 Fern  
     145 Boylston  
     163 Bay State Road  
 ELKA VIEW, Edison and Tennyson av  
 ELLIS AV, from Clarkson av northwest to Hall av n Lebanon av  
 ELM COURT, off Newell  
 ELM, from 230 East southeast to Dalton Division road at town line  
     10 Gordon  
     29 Root place  
     42 Water  
     62 High  
     70 Commonwealth av  
     60 Chickering  
     102 Pollock av  
     140 Northumberland rd  
     141 Newell  
     172 Stratford av  
     180 Livingston av  
     203 Meadow lane  
     220 Edward av  
     225 Sibley av

224 Holmes road  
 247 Ontario  
 259 Reuther av  
 285 Belvidere av  
 293 Dorchester av  
 319 Elmhurst av  
 343 Kenwood  
 395 Wood av  
 400 Egremont av  
 425 Marcella av  
 430 Dodge av  
 435 Dexter  
 450 Adelaide av  
 475 Kremlin  
     Tracy School  
     Wash'g'n town line  
     Dalton town line  
     William  
 ELMDALE PLACE, from 235 Wahconah northwesterly to Peck's rd  
 ELMER AV, on Parker property bey Abbey Lodge  
 ELMHURST AV, from 319 Elm, northeasterly n Dorchester av  
 ELMWOOD, from Cromwell av south  
 EMERSON AV, from Williams south to Cooper Parkway near Holmes Rd  
 ENSIGN AV, from Springside av near Benedict Road to Park Terrace  
 ERIE, from Huron east to Michigan near Newell  
 ESSEX, from 680 West Housatonic northeasterly to Gale  
 ESTHER TERRACE, from 499 Fenn north to Silver lake  
 EUCLID AV, from 401 West south to B. & A. R. R.  
 EVANS AV, from Clarkson av northwest to Jones av n Lebanon av  
 EXETER AV, from n Broadway, Lakeview terrace, east side Pontoosuc Lake  
 F ST, on Barker property at Barkerville  
 FAIRFIELD, from 420 South n Taylor northwesterly  
 FAIRHAVEN, on Parker Tract off Holmes rd  
 FAIRVIEW AV, from 1055 Northwesterly to Bel Air dam Greylock av Lenox av  
 FASCE PLACE, from 692 East southwesterly on Lakewood tract

FAULKNER PLACE, from 31  
Linden southerly  
FEDERAL, from Allen n Post  
Office east to First  
FEDERAL, from Lathers As-  
ton off Holmes Road  
FENN, from 108 North east to  
317 East  
41 Renne av  
81 Pearl  
82 Dunham  
135 First  
204 Willis  
231 Crosby pl  
277 Second  
353 Third  
445 Fourth  
494 Whipple  
499 Esther Terrace  
519 Lake Terrace  
FERN, from Elizabeth west to  
river and from Holly west to  
Hollister  
FIRST, from 89 East north to  
762 North  
45 Fenn  
93 Eagle  
113 B. & A. R. P  
129 Railroad av  
139 Melville  
156 Adam  
180 Hamlin  
200 Maplewood av  
220 Lincoln  
240 Maud  
272 Orchard  
298 Burbank  
314 Tyler  
FLORENCE, from Pontoosuc  
av northerly n Lenox av  
FOOTE AV, from 63 Holmes  
rd easterly to Hazel av  
FOREST PLACE, from Kel-  
logg north to 776 Tyler  
FOURTH, from 219 East  
northerly to Curtis  
52 Fenn  
101 Lake  
196 B. & A. R. R.  
227 Lincoln  
FRANCIS AV, from 258 West  
north to 58 Danforth av  
11 Circular av  
67 Division  
66 Crescent  
82 Circular av  
90 Crescent  
108 Columbus av  
138 Summer  
166 Union

192 Bradford  
234 Linden  
264 Madison av  
FRANCO TERRACE, from 40  
Brown east to Parker  
FRANKLIN, from 220 Wood-  
leigh av northeasterly to Ply-  
mouth  
FREDERICK, from 826 West  
Housatonic north to Caroline  
FREE, from Areo to Altimont  
GALE AV, from 210 Woodleigh  
av south of B. & A. R. R.  
west bey Parker av  
Parker av  
GAMWELL COURT, from 88  
Columbus av rear C. C.  
Gamwell Bldg.  
GARDEN, from 227 Lake av  
south to South av  
GARFIELD AV, from 107  
Longview Terrace, southerly  
on Lakewood tract  
GARLAND AV, No. 2, from  
1070 North bey Vernon Place  
easterly to Lafayette  
GEORGE, from 258 South  
west to 101 Elizabeth  
GIFIORD, from 344 Dalton  
rd easterly  
GILBERT, from 30 John west  
to 104 Onota  
GILBERT, from Highland av  
easterly near Peck's road  
GILLETT, from Westside av  
easterly from 36 Willard pl  
southeasterly  
GLENWOOD AV, from 391  
Tyler northerly  
GOODMAN LANE, from 516  
Wahconah east to North  
GOODRICH, from 31 Church  
to South Church  
GORDON, from 30 Elm opp  
East south and east to Water  
GORTON, east side Pontoosuc  
Lake near town line  
GOSKIN, off Holmes Rd. on  
Parker tract  
GRAND AV, from 36 Willard  
Place southeasterly on Lake-  
wood tract  
GRANT, from Westside av  
easterly  
GRAPE, off West Housatonic  
westerly  
GREEN, continuation of Gale  
av from Oswald west  
GREENDALE AV, from River-  
view av, southerly to Alber-

- marle road near West Housatonic  
 Hillcrest av  
 GREENWAY, from 44 Woodleigh av north to B.&A.R.R.  
 GREYLOCK TERRACE, from 335 Wahconah north to Taconic nill  
 GROVE, from 477 Tyler northerly  
 GRUNOW PLACE, from 20 Madison av northwesterly  
 GUILDS PLACE, from 47 Appleton av east and south to 165 East Housatonic  
 HALL PLACE, from 67 Madison av near Francis av south  
 HAMILTON PLACE, 62 Columbus av north to 73 Summer  
 HAMLIN, from 180 First east to 183 Second  
 35 Wellington av  
 HAMPSHIRE, from 79 Woodleigh av south to W. Housatonic  
 HANCOCK ROAD, from 1355 North at Pontoosuc lake west  
 HANCOCK TERRACE, from Hancock rd southerly  
 HARDING, from 432 South northwesterly  
 HARRIS, southerly from 143 West Housatonic to Fern  
 37 Cedar  
 HAROLD, from 52 Chickering west to High  
 HART, from Longfellow av, bey Regent, southerly  
 HARVARD, from 1025 Tyler northwesterly to Springside av  
 HARVARD COURT, rear 79 Harvard  
 HARWICH, from Winship av on Lake View Terrace, Pontoosuc Lake  
 HATHAWAY, from Ashley northeast to Sackett, crosses Lyman near Housatonic river  
 HAWK, from Kearney av west to Toronita av n Peck's rd  
 HAWTHORNE AV, from 220 West Housatonic to Mill  
 Oxford  
 HAYES PLACE, from 75 Linden south  
 HAZELWOOD TERRACE, from 350 Elm south to Marian av  
 HAZEL PLACE, northerly  
 from Larch on Noble's tract at Junction  
 HEMLOCK, Cheshire rd westerly  
 HENRY AV, from 216 South west to 119 West Housatonic  
 51 Elizabeth  
 75 Atwood av  
 79 East Mill  
 HIGH, from 62 Elm southerly to 337 Pomeroy av  
 33 E. Housatonic Ext  
 153 Dawes av  
 205 William  
 HIGHLAND AV, from 360 Peck's road opp Upper Mill northerly to Hancock road  
 HILLSIDE from 248 Onota east to King  
 HILLCREST AV, northeasterly from Riverview av near West Housatonic  
 Lyric  
 Orca  
 Greendale av  
 HOLLISTER, from 171 West Housatonic southerly to Fern  
 HOLLY, from 17 Cedar south to Fern  
 HOLMES ROAD, from 224 Elm south to Lenox line  
 52 Malcolm av  
 63 Foote av  
 73 Marian av  
 91 Strong av  
 102 Dawes av  
 174 William  
 324 Pomeroy av  
 HOLT, from Mervin near Pontoosuc Lake  
 HONWEE ROAD, from Constitution Road westerly to Overlook Road near Hancock road, Pontoosuc Lake  
 HOOVER, from Bryan easterly  
 HOPE, from Pembroke av south to Arch  
 HOWARD, from 118 East Housatonic south to 237 Pomeroy av  
 93 Dawes av  
 HUBBARD AV, from 800 Dalton Av, Coltsville, southeasterly to East, and continuing to Dalton Div. rd  
 HUDSON, northeast side Pontoosuc Lake  
 HUGHS, from Bryan easterly  
 HULL AV, from 48 Myrtle east to Pine Pleasure av

HURLBUT, from 84 S. Church north to 157 New West  
HURON, from 180 Newell southerly to Superior  
INDIAN, from 261 Linden southerly bet Onota and Pacific  
IROQUOIS, from W. Housatonic northerly n Tillotsons  
IRWIN, northeast side Pontoosuc Lake, near Town Line  
JACOBY AV, westerly from Parker av near R. R. crossing  
JAMES, from Mohegan west to Roberts on old Fair Ground property  
JASON, from 541 West opp. Valentine rd south to Gale av  
JEEBE, at Pontoosuc Lake n Hancock rd  
JEFFERSON, from 254 West Housatonic northerly  
JOHN, from 338 Columbus av northerly to 203 Linden  
30 Gilbert  
58 West Union  
83 Monroe  
JONES AV, from Doan av, northeast n Lebanon av  
JORDAN AV, see Deering  
JUBILEE TERRACE, from 73 Francis av westerly  
JUNCTION, a section on Dalton old road near R. R. junction  
KEARNEY AV, from 400 Peck's rd north  
KEARNEY TERRACE, from 45 High easterly  
KELLOGG, from 2 Brown east to Woodlawn av  
21 Parker  
Plunkett  
Forest Pl  
KELSYTH ROAD, north from Aberdeen road to Cole av  
KENILWORTH, from Pomeroy av bey High, south  
KENT AV, from 665 North west to 78 Seymour  
26 Pitt  
KENWOOD, from 343 Elm bey Dorchester av northeasterly to Tampa Court  
KING, from 214 Linden north to Campbell  
Von Nida av  
Martin  
Warriner  
KNOLLWOOD AV, northerly

on Lake View Terrace near Pontoosuc Lake  
KNOX, from 24 Longfellow av southerly  
KREMLIN, from 475 Elm northerly on Pleasure Park tract  
LAFAYETTE, from Crane av southerly to Stratford av  
LAFLIN TER, from 133 Pomeroy av easterly  
LAKE, from 118 Second east to 65 Third, then from 58 Third east to 101 Fourth  
33 Third  
LAKE AV, from 309 Onota to Onota Lake, then to 405 Peck's road  
Valentine road  
LAKECROFT, from Highland av east to Tampa av  
LAKELAND AV, from Pinehurst av westerly to Hancock road  
LAKEVIEW, from 1644 North northeast near Pontoosuc Lake  
LAKEWOOD TRACT, near Goodrich lake off Newell  
LANARK ROAD, northerly from Aberdeen road to Cole av  
LANCKTON COURT, from 89 Fourth n Lake  
LANESBORO ROAD, from Peck's road junction Hancock road north to town line  
LARCH, easterly from Dalton road on Noble's tract  
LASHO, on Lakewood Tract near Newell  
LATHERS AV, off 977 Holmes rd East  
LAUREL, from Dalton road easterly to B. & A. R. R. on Noble's tract  
LEBANON AV, (formerly Stearnsville road) from 841 W. Housatonic southwesterly to town line  
LEE, from Hancock road southerly n Pontoosuc Lake  
LEIDHOLD PLACE, westerly from 241 Dewey av  
LENOX AV, from 92 Wahconah to 522 Wahconah  
Washington av  
Weller av  
Pontoosuc av  
Sherrill av  
Fairview av

Forest  
 Wilson Lane  
**LEXINGTON PARKWAY**,  
 from 216 Dawes av, south to  
 William  
**LIBERTY**, from 24 Depot  
 north to 33 Morton pl  
**LINCOLN**, from 220 First east  
 to 227 Fourth  
 37 Wellington av 80 Pleasant  
 61 Second 106 Cherry  
 136 Oak  
**LINCOLN TERRACE**, from  
 257 West Housatonic south  
**LINDEN**, from 463 North west  
 to Summit  
 29 Faulkner Place  
 38 Seymour  
 75 Hayes pl  
 94 Francis av  
 118 Daniels av  
 150 Robbins av  
 173 Dewey av  
 203 John  
 214 King  
 242 Onota  
 Pacific  
 Summit av  
 Terrace av  
**LINN**, between James and  
 Plinn, old fair grounds prop-  
 erty running east and west  
**LIVINGSTON AV**, from 180  
 Elm south to Dawes av  
**LOCKWOOD**, from Newell av  
 north to East  
**LOCUST**, from 1 Curtis north  
 to 170 Burbank  
 13 Maple  
 33 Willow  
**LOMBARD**, from 372 Newell  
 easterly  
**LONGFELLOW AV**, from 250  
 Newell southeasterly to near  
 Goodrich Lake  
**LONGVIEW TERRACE**, from  
 136 Parkside av, southeast  
 and southwest to Yale and bey  
**LONGVIEW TER. EXT.**, con-  
 tinuation Longview Ter.  
**LOUISE**, from Vivian av east-  
 erly near Peck's rd  
**LOWDEN'S LANE**, from 255  
 Pomeroy av n Lowden's  
 House  
**LOWER BARKERVILLE**,  
 from junction Tillotsons and  
 Stearnsville road southwest  
 n B. & A. R. R. to Stearns-  
 ville

**LUCILLE**, from Vivian av  
 easterly n Peck's rd  
**LYMAN**, from 370 East easter-  
 ly to Newell  
**LYRIC**, from Hillcrest av,  
 southerly near West Housa-  
 tonic  
**MABEL**, from Foote av south  
 to Marian av off 61 Holmes  
 rd  
**MADISON AV**, from 561  
 North west to 258 Dewey av  
 42 Seymour  
 82 Tierney's pl  
 96 Francis av  
 118 Daniels av  
 144 Robbins av  
**MAHANNA**, from South near  
 Cole av easterly  
**MAIDEN LANE**, from Pom-  
 eroy av east to Holmes road  
**MALCOLM AV**, from 66  
 Holmes road westerly to Pol-  
 lock av  
**MALDEN**, from Cromwell av  
 south\* to Berkshire av  
**MALONEY**, from Alcove,  
 northerly to Pilon  
**MAPLE**, from 48 Cherry east  
 to 13 Spring  
**MAPLE AV**—See Hubbard av  
**MAPLEWOOD AV**, from 450  
 North to 15 Wellington av  
 50 First  
**MARCELLA AV**, from 445  
 Elm northerly on Pleasure  
 Park tract  
**MARIAN AV**, from 75 Holmes  
 rd easterly  
**MARKET**, from 85 North  
 west to 88 McKay  
**MARKOWITZ PLACE**, from  
 John near West Union  
**MARSHALL AV**, from lower  
 Pomeroy av east to Holmes  
 rd  
**MARTIN**, from 260 Onota  
 easterly to King  
**MASSACHUSETTS AV**, from  
 33 High easterly to Pollock av  
**MAUD**, from 240 First east  
**MCALLISTER**, from Westside  
 av easterly near Peck's Road  
**MCARTHUR**, from 367 Onota  
 west and north to Stevenson  
**McKAY**, from 48 West north to  
 47 Morton place  
 62 Burbank place  
 88 Market  
 122 Depot

McLAUGHLIN PLACE, from 107 Second near High school westerly to Common  
 MEAD AV, from Clarkson av, northwest to Hall av, n Lebanon av  
 MEADOW LANE, from 203 Elm north to 70 Newell  
 MELROSE AV, from 94 Parkside av south to Goodrich Lake  
 MELVILLE, from 300 North east to 139 First  
 33 North Pearl  
 MERRIAM, from 381 West south to South Merriam at B. & A. R. R.  
 MERWYN, from Andrew easterly near Lanesboro line, Pontoosuc Lake  
 MICHIGAN AV, from 200 Newell southerly to Erie  
 MIDDLE LENOX ROAD, from Holmes rd n Lenox town line, south to n New Lenox  
 MILAN, from 28 Newell av north to 610 East  
 MILL, from 327 West southerly to 136 West Housatonic  
 43 Mill Court  
 77 B. & A. R. R.  
 81 South Church  
 Hawthorne  
 Oxford  
 MILL COURT, from 43 Mill south to B. & A. R. R.  
 MILLER AV, from 227 Lake av south  
 MILTON AV, from Coltsville northwesterly to Partridge road  
 MOHAWK, from W. Housatonic, northerly near Tillotsons  
 MOHEGAN, from Plinn northerly to Wilson and beyond  
 MONROE, from 83 John to 156 Onota  
 MONTELEONE PLACE, from 141 Second westerly to Common  
 MONTGOMERY AV, from 12 Weller av north to Vernon place  
 MONTVIEW, from Lakeview east, northeast side Pontoosuc Lake  
 MOORELAND, from Hancock road easterly, near Pontoosuc Lake

MORGAN, from 74 Lebanon av northerly  
 MORIN, from Highland av to Westside av  
 MORTON PLACE, from 167 North westerly to 52 Depot  
 33 Liberty  
 47 McKay  
 MORNINGSIDE, so-called section in northeast part of City, east of Second and north of R. R.  
 MOUNT PLEASANT, southside Pontoosuc Lake  
 MOUNTAIN ROAD, from New Lenox road at Sykes School House southeast to town line  
 MOUNTAIN ROAD, continuation of Brick House rd northwest to Hancock town line  
 MURPHY TERRACE, from 1200 North easterly  
 MURRAY, off Gorton, northeast side Pontoosuc Lake  
 MYRTLE, from 97 Tyler north 25 Stoddard av  
 MYSTIC, from 47 Newell north to Housatonic river  
 NAPLES AV, from Richardson south on Lakewood tract  
 NARAGANSETT AV, west shore Pontoosuc Lake  
 NATHAN PLACE, from 59 Fourth westerly n Fenn  
 NEWELL, from 141 Elm easterly to 602 East  
 27 Crosier av Huron  
 45 Mystic Michigan  
 65 Day Dorchester av  
 70 Meadow Longfellow av  
 84 Boice Edison av  
 95 Ashley Tennyson av  
 Lyman Radcliffe av  
 Sibley av Pembroke av  
 Sackett Parkside av  
 Ontario Newell av  
 NEWELL PLACE, off Newell  
 NEW HAMPSHIRE AVE, from 144 Dalton av, south to Tyler  
 NEW LENOX ROAD, from 460 William east of Holmes road south to town line  
 Mountain road  
 NEW ROAD, from 1235 North, northerly and east to 1293 North

NEW SOUTH MOUNTAIN  
 ROAD, from 700 South west  
 and northwesterly  
 NEWTON AV, from Hancock  
 rd southerly near P. Lake  
 NEW WEST, from 149 West  
 westerly and north to 307  
 West  
     19 Center 85 Church  
     185 Hurlbut  
 NEW YORK AV, from Dalton  
 av beyond Rhode Island av  
 south  
 NOBLE AV, from 37 West  
 Housatonic south and west  
 to 11 Elizabeth  
 NOBLEHURST AV, from 444  
 Pomeroy av on Overview  
 tract south to river  
 NORMAN AV, from 285  
 Springside av to Park Terrace  
 NORTH, from junction Park  
 Square, South and West  
 streets north three miles to  
 Lanesboro town line at Pon-  
 toosuc Lake  
     58 School  
     61 Burbank pl  
     85 Market  
     92 Dunham  
     108 Fenn  
     113 Depot  
     165 Morton place  
     200 Eagle Square  
     Eagle St.  
     201 Columbus av  
     263 Summer  
     300 Melville  
     321 Union  
     363 Bradford  
     446 Maplewood av  
     463 Linden  
     536 Oatman Terrace  
     White Terrace  
     561 Madison av  
     644 Orchard  
     665 Kent av  
     707 Wahconah  
     708 Burbank  
     First  
     724 Tyler  
     762 Stoddard av  
     763 Russell Terrace  
     789 Charles  
     800 Springside av  
     817 Appletree av  
     818 Abbott  
     829 Weller av  
     Sherrill av  
     View av

Vernon pl  
 Stratford  
 Forest  
 Longview  
 Cromwell  
 Wilson Lane  
 1154 Crane av  
 1164 Burke av  
 1177 Wahconah  
     Murphy pl  
 1235 New Road  
 1293 New Road  
 1355 Hancock road  
     Pontoosuc Lake  
     Broadway  
     Yarmouth  
 NORTH PEARL, from 15  
 Railroad av north to 30  
 Maplewood av  
     21 Melville  
 NORTH ROAD, continuation  
 north av off 351 Onota  
 NORTHRUP, from 44 Union  
 north to 43 Bradford  
 NORTHUMBERLAND RD.,  
 from 140 Elm east of Pollock  
 av southerly to Dawes at  
 Malcolm  
 NORWAY PLACE, from 11  
 Madison south and west  
 NYE, from Burke av south n  
 North  
 OAK, from 132 Lincoln south  
 to B. & A. R. R.  
 OAKHURST AV, from Orlan-  
 do av westerly west side Pon-  
 toosuc Lake  
 OATMAN TER., from 530  
 North easterly  
 OGDEN COURT, from East  
 bey Lyman to Silver Lake  
 OLIVER AV, off Holmes rd  
 west on Parker property bey  
 Abbey Lodge  
 ONOTA, from 364 West north-  
 erly to 185 Peck's road  
     71 Columbus av  
     104 Gilbert  
     132 West Union  
     156 Monroe  
     186 Linden  
     247 Warner  
     271 Von Nida  
     274 Martin  
     285 South av  
     297 View  
     307 Lake av  
     McArthur  
     331 North av  
     Campbell

ONTARIO, from 247 Elm  
northeast and north to  
Newell

ORA, from Plumb to Stanton  
off Holmes Road

ORCA, from Hillcrest av south-  
erly near West Housatonic

ORCHARD, from 656 North  
east to 275 Second

35 First

76 Wellington av

ORIOLE AV, from Kearney av  
west to Toronita av near  
Peck's rd

ORLANDO AV, from Hancock  
road southerly west side Pon-  
toosuc Lake

OSWALD AV, northerly from  
720 West Housatonic north  
to Gale av

OTIS, from Brombach to High-  
land av n Peck's rd

OVERLOOK ROAD, from  
Hancock rd northeast to  
Saddle Ball View n Pontoosuc  
Lake

OXFORD, from 170 Mill west  
to Hawthorne

Brenton Terrace

PACIFIC, from 279 Linden,  
southerly opp Terrace av

PACIFIC (NORTH) continua-  
tion of Pacific

PAISLEY TER., from 80  
Dawes av south and west to  
Hugh

PALM AV, from Highland av  
to Orlando av off Peck's rd

PARK, from 19 Wahconah  
west to Seymour and beyond

PARKER, from 21 Kellogg  
north to Springside av

PARKER AV, from 990 West  
south to West Housatonic

Gale av

PARK PLACE, north side of  
Park Square from North to  
Allen

PARKSIDE AV, from 356  
Newell near river easterly to  
East

PARK SQUARE, center of  
town containing four acres  
bounded by Park pl., Bank  
Row, North, South and East  
streets

PARTRIDGE ROAD, from  
Crane av at Unkamet farm  
northeasterly to Lanesboro  
town line

PAUL AV, from 254 Peck's rd  
northeasterly

PEARL, from 83 Fenn north  
to 80 Eagle

PECK'S HILL—See Onota

PECK'S ROAD, from 255  
Wahconah northerly to  
Churchill junction Lanesboro  
road

38 Russell lane

129 Russell

189 Onota

Highland av

405 Lake av

Lanesboro road

PEMBROKE AV, from 320  
Newell near Parkside av,  
easterly to Hope and Rich-  
ardson

PERRINE AV, from 305  
Springside av to Park Ter.

PIERCE, northerly on Lake-  
view tract, northeast side  
Pontoosuc Lake

PINE, from 321 Tyler north  
to Hull av

PINEHURST AV, from 10  
Willard place, southerly on  
Lakewood tract

PITT, from 26 Kent av to 19  
Park

PITTSFIELD AV, from Dal-  
ton av to Elberon av

PLEASANT, from 156 Second  
north to 80 Lincoln

PLEASURE AV, from 157  
Tyler north to Hull av  
27 Stoddard av

PLINN, from Roberts easterly  
on old Fair grounds property

PLUMB, on Parker property  
off Holmes Road west, bey  
Abbey Lodge

PLUNKETT, from 49 Kellogg  
to 248 Tyler and beyond

PLYMOUTH, from West Hou-  
satonic northeasterly to Gale  
av

POLLOCK AV, from 102 Elm  
south to Dawes av

POMEROY AV, from 118  
East southwesterly to Holmes  
road

86 East Housatonic

124 Taconic

127 Laffin Terrace

168 Broad

237 Howard

264 Crofut

337 High

- Appleton Parkway  
 Brunswick  
 Warwick  
 Noblehurst av  
 Revilla Terrace
- POND**, from 142 Second east  
 to 89 Third
- PONTOOSUC AV**, from 125  
 Lenox av west to 272 Wah-  
 conah
- Briggs av  
 Richmond av
- POWERS PLACE**, from 73  
 Circular av west
- PRINCETON**, from Longview  
 Terrace southwesterly on  
 Lakewood tract
- PROSPECT**, from 43 Daniels  
 av to 142 Dewey av  
 22 Robbins av
- RADCLIFFE AV**, from 300  
 Newell near Parkside av  
 southeasterly
- RAILROAD AV**, from a point  
 below North Pearl westerly  
 15 North Pearl
- RAY**, northeast side Pontoosuc  
 Lake on Lake View tract
- RECTOR**, at Junction easterly  
 from 320 Dalton road on  
 Noble's tract
- REED**, from 176 South west  
 to 17 Elizabeth
- REGENT**, from Longfellow av  
 bey Belmont southwest
- RENNE AV**, from 41 Fenn  
 north to Eagle st
- REUTER AV**, from 259 Elm  
 northerly
- REVERE PARKWAY**, from  
 240 Dawes av south to Wil-  
 liam
- REVILLA TERRACE**, from  
 530 Pomeroy av west to  
 Housatonic river
- REYNOLDS AV**, from High-  
 land av easterly
- RHODE ISLAND AV**, from  
 174 Dalton av south
- RICHARDSON**, from 56 Park-  
 side av south
- RICHMOND AV**, from 21  
 Briggs av west and north to  
 19 Pontoosuc av
- RICHMOND ROAD**, from  
 Barkerville Upper near junc-  
 tion Barkerville Cross Road  
 southwest to Richmond town  
 line
- RICHMOND ROAD**. from
- Lebanon Avenue, at Shaker  
 Village southwest to Rich-  
 mond town line
- RIDGEWAY AV**, from Dalton  
 av n Allen Gate
- RING**, from 290 Peck's rd  
 north n Peck School
- RIVERVIEW**, from West Hou-  
 satic near junction Wood-  
 leigh av southwesterly
- RIVERWOOD ROAD**  
 from Pomeroy av n High  
 south and east to Warwick
- ROBBINS AV**, from 14 Cir-  
 cular av north to Danforth av
- 17 Division  
 61 Circular av  
 69 Columbus av  
 111 Southern av  
 123 Prospect  
 159 Bradford  
 201 Linden  
 231 Madison av
- ROBERT**, from Plinn north to  
 Watson, on old Fair Ground
- ROLAND**, from Brown bey  
 Springside av east to Dickin-  
 son av and beyond
- ROOT PL**, from 29 Elm east
- ROSTONE PLACE**, from 99  
 Second next High School,  
 westerly to Common
- ROXBURY AV**, northerly to  
 Yarmouth on Lakeview Ter-  
 race near Pontoosuc Lake
- RUSSELL TERRACE**, from  
 763 North westerly to 48  
 Wahconah
- RUTLEDGE AV**, from 102  
 Parkside av southwest to  
 Goodrich Lake, on Lakewood  
 tract
- SACKETT**, from 139 Newell  
 north west to Hathaway
- SADDLE BALL VIEW**, from  
 Overlook Road, off Hancock  
 rd, south shore Pontoosuc
- SADLER AV**, from 241 Spring-  
 side av to Broad View Ter-  
 race
- SANTA MARIE PLACE**, from  
 Parker av south of B. & A.  
 R. R., Lower Barkerville
- SATINET**, from 273 New  
 West to Mill court
- SAVOY**, from Brombach to  
 Highland av off Peck,s rd
- SCAMMELL AV**, from 209  
 Springside av north to Broad  
 View Terrace

SCHOOL, from 62 North east  
to 65 Allen  
SCHOOL HOUSE ROAD, from  
Richmond High Road south  
west to Swamp rd  
SECOND, from 155 East north  
to 86 Burbank  
56 Fenn  
91 Rostone Place  
95 McLaughlin pl  
94 Silver  
117 Wallace pl  
118 Lake  
127 Coleman Terrace  
137 Avon pl  
141 Monteleone pl  
142 Pond  
150 B. & A. R. R.  
158 Adam  
183 Hamlin  
223 Lincoln  
275 Orchard  
SERPENTINE AV, from 159  
Woodleigh av to West Hou-  
satic  
SEVENTH, from Lake av  
north to North av  
SEYMOUR, from 38 Linden  
northerly to 75 Wahconah  
33 Madison av  
76 Kent av  
57 Danforth av  
83 Turner av  
108 Park  
SHAKER ROAD, from Leban-  
on av bey B. & A. R.  
northeastrly  
SHEFFIELD, from Becket to  
Hancock rd  
SHERRILL AV, from Lenox  
av near Bel Air Mill east to  
North  
SIBLEY AV, from 219 Elm bey  
Meadow Lane, north to  
Newell  
SILVER, from 94 Second east  
to 39 Third  
SIXTH, from Lake av to North  
av  
SLOAN, from Warriner av,  
northerly to Campbell  
SMITH, from 81 Burbank  
north to Tyler  
SMITH'S MOUNTAIN RD  
from Cascade westerly  
SOMERSET AV, from Dalton  
av north  
SOUTH, from junction North,  
East and West at Park Sq.  
south to Lenox town line

27 Bank Row  
104 Church  
143 East Housatic  
144 West Housatic  
173 Taconic  
176 Reed  
198 Clinton av  
216 Henry av  
221 Broad  
242 Buel  
264 George  
318 Boylston  
346 Bay State Road  
357 Crofut  
370 Taylor  
420 Fairfield  
432 Harding  
500 Cole av  
519 Warren Terrace  
520 Spadina Parkway  
568 South Mountain  
690 New South Mt. Rd.  
SOUTH APPLETON AV, from  
30 Dawes av southeasterly  
to William  
SOUTH AV, from 279 Onota  
west to Garden  
SOUTH CHURCH, from 20  
Goodrich west to 81 Mill  
20 Center  
84 Hurlbut  
SOUTHERN AV, from 111  
Robbins av west to 130  
Dewey av  
SOUTH JOHN, from 346 West  
to 351 Columbus av  
SOUTH MERRIAM, from 22  
Woodleigh av north to Mer-  
riam at B. & A. R. R.  
SOUTH MOUNTAIN, from  
568 South west to Barker-  
ville upper road  
SOUTH ONOTA, from 365  
West south to B. & A. R. R.  
SPADINA PARKWAY, from  
520 South, westerly  
SPENCER, from 50 Long-  
fellow av, bey Arthur south-  
erly to Superior  
SPRING, from 236 Onota west  
to Terrace av  
SPRINGSIDE AV, from 800  
North easterly to Benedict rd  
Springside Park  
Pine  
187 Brown  
211 Scammell av  
220 Parker  
219 Draper av  
243 Sadler av

- 250 Plunkett  
 261 Dickinson av  
 281 Norman av  
 290 Curtis Terrace  
 305 Perrine av  
 312 Woodlawn av  
 317 Alden av  
 340 Westminster  
 361 Stanley  
     Harvard  
     Dartmouth  
     Ensign av  
 SPRINGSIDE PARK, former-  
     ly abbott Park  
 SPRUCE, from Ventura av  
     northeasterly on Lakewood  
     tract  
 STANLEY AV, from 361  
     Springside av, north to Park  
     terrace  
 STANTON AV, off Holmes rd  
     on Parker tract bey Abbey  
     Lodge  
 STANWOOD, northeast side  
     Pontoosuc Lake on Lakeview  
     tract  
 ST. CHARLES PLACE, rear  
     89 Briggs av near St. Charles'  
     Church  
 STEARNS AV, from Doan av,  
     northeast n Lebanon av  
 STEVENSON, from 379 Onota  
     near Cemetery westerly  
 STEVENS, from 458 Peck's rd  
     northerly  
 STODDARD AV, from 762  
     North east to Grove  
     25 Myrtle  
     43 Pleasure av  
     74 Courtland pl  
     86 Pine  
     136 Glenwood  
     170 Grove  
 STRATFORD AV, No. 172,  
     from Elm by Northumber-  
     land rd southerly to Dawes av  
     Malcolm av  
 STRONG AV, from 87 Holmes  
     rd easterly to Egremont av  
 STUDENTS LANE, from 40  
     Peck's Road north to 43  
     Alcove  
 SUMMER, from 265 North  
     west to 138 Francis av  
 SUMMIT AV, from 298 Linden  
     north to Walnut  
 SUPERIOR, from Ontario,  
     easterly to Dorchester av  
 TACONIC, from 173 South  
     east to 118 Pomeroy av  
     38 Wendell av  
     57 Learned's Lane  
     Bartlett av  
 TACONIC ISLAND, near Ta-  
     conic Mill  
 TAMARACK ROAD, from  
     South Mountain southerly  
     westerly and north to Bar-  
     kerville upper road  
 TAMPA COURT, from Dor-  
     chester av, east to Elmhurst  
     av  
 TANNER, from Dickinson av  
     to Benedict road  
 TAUBERT AV, from Indian  
     west to Atlantic  
 TAYLOR, from 370 South  
     westerly to Housatonic river  
 TENNYSON AV, from 288  
     Newell near Radcliffe easter-  
     ly  
 TERRACE AV, from 276 Lin-  
     den north to Walnut  
 THAYER, northeast side Pon-  
     toosuc Lake on Lakeview  
     tract  
 THIRD, from 351 Fenn north  
     to B. & A. R. R.  
     39 Silver  
     58 and 65 Lake  
     89 Pond  
 THOMAS ISLAND, north end  
     Onota Lake, off Peck's rd  
 THOMPSON, northeast side  
     Pontoosuc Lake on Lakeview  
     tract  
 THOMSON PLACE, from 115  
     High to Commonwealth av  
 TIERNEY'S PLACE, from 82  
     Madison av northerly  
 TORONETA AV, from 420  
     Peck's road north  
 TURNER AV, from 81 Sey-  
     mour west to Housatonic  
     River  
 TYLER, from 724 North east  
     to benedict road  
     25 First  
     111 Myrtle  
     193 Pleasure av  
     194 Smith  
     269 Courtland pl  
     307 Pine  
     383 Glenwood  
     477 Grove  
     496 Burbank  
     537 Brown  
     617 Parker  
     699 Plunkett  
     749 Curtis Terrace

772 Forest pl  
825 Woodlawn av  
1029 Harvard  
1117 Dartmouth  
1185 Benedict road  
UNDERHILL PLACE, from  
455 South easterly  
UNION, from 321 North west  
to 52 Daniels av  
44 Northrup  
208 Francis av  
VALENTINE ROAD, from  
600 West opp. Jason northerly  
to Lake av  
VALLEY ROAD, from near  
Peck's Road northeasterly  
VENTURA AV, from 160  
Parkside av southeasterly to  
Willard pl  
VERMONT, crosses Ontario  
north of 171 Newell  
VERNON PLACE, from North  
bey Fair View av west to  
Lenox av  
VICTOR, from 370 Dalton  
Road southeasterly  
VIEW, from 297 Onota west  
to Daniels av  
VINAL AV, off Holmes rd bey  
Abbey Lodge westerly to  
Cummings av  
VINE, on Parker property bey  
Abbey Lodge off Holmes rd  
VIVIAN AV, from 340 Peck's  
rd northerly  
VON NIDA AV, from 69 King  
west to Onota  
WAHCONAH, from 707 North  
northerly to 1177 North  
19 Park  
42 Russell Terrace  
70 Charles  
75 Seymour  
88 Lenox av  
128 Briggs av  
174 Canal av  
185 Campbell  
189 Cemetery Gate  
213 Russell's  
252 Pontoosuc av  
255 Peck's road  
268 Bel Air av  
309 Alcove  
326 Bel Air av  
421 Greylock Terrace  
469 Wilson  
522 Lenox av  
WALL, from Plumb to Elmer  
off Holmes Road  
WALNUT, see Glenwood av


WALNUT, from 251 Onota  
west to junction Summit av  
and Daniels  
WALLACE PLACE, from 119  
Second west to Common  
WARREN TERRACE, from  
519 South bey Cole av east-  
erly  
WARRINER, from 298 Onota  
easterly to King  
WARWICK, from Pomeroy av  
near Noblehurst, south to  
Appleton Parkway and bey  
WASHINGTON AV, from 27  
Lenox av west to 4 Briggs av  
WASHINGTON ROAD, from  
end Elm easterly to Washing-  
ton town line  
WATER, changed to Deming  
WATSON, from Greylock Ter-  
race, west to Davis on old  
Fair Grounds tract  
WAUBEEK ROAD, from Sad-  
dle Ball View easterly n Pon-  
toosuc Lake  
WAVERLY, from 146 Dawes  
av south to Williams  
WAY, from Plumb to Elmer off  
Holmes Road  
WELDEN, from 138 Crane av  
northerly  
WELLER AV, from 839 North  
west to 25 Briggs av  
Greylock av  
61 Lenox av  
WELLINGTON AV, from 35  
Hamlin, north to 76 Orchard  
15 Maplewood av  
37 Lincoln  
WENDELL AV, from 68 East  
south to Crofut  
35 Broad  
85 East Housatonic  
117 Taconic  
WENDELL AV ANNEX, from  
67 East opposite Wendell av  
east to Federal  
WEST, from junction of North  
and South at Park Square  
west to Hancock town line  
48 McKay  
86 Clapp av  
85 Edwin  
145 Center  
145 New West  
Union Depot  
258 Francis av  
286 Dewey av  
305 New West  
323 Mill


341 Jordan av  
 346 S. John  
 364 Onota  
 365 South Onota  
 381 Merriam  
 395 Euclid av  
 425 Backman av  
     Valentine road  
     Jason  
     Parker av  
     Churchill  
 WESTCHESTER AV, from  
     south of Broadway to Yar-  
     mouth northerly on Lake  
     View Terrace  
 WEST HOUSATONIC, from  
     144 South westerly to 320  
     Lebanon av  
     37 Noble  
     62 Center  
     63 Elizabeth  
     68 Worthington  
     119 Henry av  
     136 Mill  
     143 Harris  
     146 Beech Grove av  
     171 Hollister  
     188 Brenton Terrace  
     Clapp Park  
     Hawthorne av  
     274 N. Y., N. H. & H.  
     R. R.  
     257 Lincoln Terrace  
     Jefferson  
     Woodleigh av  
     Serpentine av  
     Barkerville Up'r rd  
     Mohegan  
     Yukon  
     Osceola  
     Albermarle rd  
     Riverview av  
     Zoar  
     Tillotson Mill  
     Plymouth  
     Essex  
     Gale av  
     Oswald  
     Frederick  
     Lebanon av  
     Caroline  
     Parker av  
     Lebanon av  
 WESTMINSTER, from 41  
     Dalton av northerly to  
     Springside av  
 WESTON, from 64 Appleton  
     av westerly  
 WESTOVER, from 30 Egre-  
     mont av west to Hazel av

WESTSIDE AV, from Peck's  
     Road northerly  
 WEST UNION, from Housa-  
     tonic river rear 64 John west  
     to 132 Onota  
 WHIPPLE, from 261 East  
     northerly to 494 Fenn  
 WHITEHEAD PLACE, from  
     103 Pomeroy easterly  
 WHITE TERRACE, from 584  
     North easterly  
 WHITTIER AV, near Emerson  
     av and Holmes rd  
 WIGMORE, from Lake av  
     south next bey Garden  
 WILLARD PLACE, from  
     Longview av northeasterly on  
     Lakewood tract  
 WILLEY, from 262 Peck's rd  
     n Peck's school, North  
 WILLIAM, from 205 High east  
     to 690 Elm  
     Boulevard  
     246 Holmes rd  
     New Lenox rd  
     Elm  
 WILLIS, from 113 East to 204  
     Fenn  
 WILLOW, from 74 Cherry  
     east to 33 Spring  
 WILSON, from 401 Wahconah  
     and Greylock Terrace west-  
     erly  
     Calumet  
     Mohegan  
 WINSHIP AV, from Harwich  
     northerly on Lakeview Ter-  
     race near Pontoosuc Lake  
 WINDSOR AV, from Dalton  
     av on Allen tract  
 WINTER, from 69 Curtis  
     north to 194 Burbank  
 WOOD AV, from 395 Elm  
     northerly  
 WOODLAWN AV, from 455  
     East at General Electric  
     shops north to Springside av  
     Kellogg  
     Tyler  
 WOODLEIGH AV, from 252  
     West Housatonic at N. Y.,  
     N. H. & H. R. R. bridge  
     westerly to West Housatonic  
     at Tillotsons  
     26 South Merriam  
     44 Greenway  
     52 Britton  
     77 Hampshire  
     157 Serpentine av  
     190 Gale av


WOODSIDE AV, from High-  
land av easterly n Peck's rd  
WORTHEN, from Crane av  
north near North  
WORTHINGTON, from 68  
West Housatonic and 96  
Center west and south  
YALE, from Longview Ter-  
race southeasterly to Beech-  
wood on Lakewood tract


YARMOUTH from 1610 North  
easterly on Lake View Ter-  
race, Pontoosuc Lake  
YOKUN, from West Housa-  
tonic near end Woodleigh av,  
northerly n Tillotsons  
ZENO, from 698 East at B. S.  
R. R. Power House southerly  
ZOAR, from West Housatonic  
near junction Woodleigh av  
southerly near Tillotsons














LIBRARY OF CONGRESS



0 027 272 357 6